Grantee: Puerto Rico

Grant: B-08-DI-72-0001

October 1, 2010 thru December 31, 2010 Performance



| Grant Number: B-08-DI-72-0001 | Obligation Date: | Award Date: |
|---|----------------------------------|--|
| Grantee Name: Puerto Rico | Contract End Date: | Review by HUD: Reviewed and Approved |
| Grant Award Amount: \$29,982,887.00 | Grant Status: Active | QPR Contact: Aida Gracia - Rivera |
| LOCCS Authorized Amount: \$29,982,887.00 | Estimated PI/RL Funds: \$0.00 | |
| Total Budget: | | |

\$29,982,887.00

Disasters:

Declaration Number

FEMA-1798-PR

Narratives

Disaster Damage:

Disaster Damage:

REPORTED FEMA DAMAGES AND RECOVERY NEEDS RESULTING FROM FEMA DR-1798-PR

The severe storm and flooding had considerable effects on the local population. An estimated 630 people in the affected areas were evacuated to shelters. In addition to structural damage cause by the flood waters, agricultural damage was sustained by coffee, plantains, and other minor crops. In response to the significant flooding, federal authorities issued a disaster declaration for portions of the island. Intermittent periods of rain persisted across Puerto Rico during the days following the peak flood event, exacerbating conditions in municipalities previously affected by the floods. It was not until the night of September 27th that drier air moved into Puerto Rico. The response of the government of Puerto Rico towards this event began with the commencement of the emergency and continued until recovery operations were initiated. The operations were devoted primarily to the protection of life and property. The recovery began as soon as the emergency conditions permitted the recovery operations to restore systems to normal. Short term recovery actions were taken to assess damages and to return normal life systems to operating standards. This action will continue until both short and long range operations are completed. Agencies and Departments of the local government continued functioning in their normal roles as required meeting the conditions generated by said emergency.

The Federal Emergency Agency and the Commonwealth of Puerto Rico delivered support to the affected individuals and business in their recovery process. As part of this process 36,159 homes were inspected to verify related damages, resulting in the approval of disaster relief funds under FEMA. The Disaster Recovery Centers (DRCS) provided assistance to 35,511 residents from the 26 disaster declared municipalities supporting them in the application process and providing information about the available disaster assistance programs. The small business administration (SBA) issued 7,453 low interests, long term loan applications to home owners, renters and businesses of all sizes, to help repair or replace damaged personal property.

FUNDING RESOURCES FOR DISASTER RECOVERY

A. Severe Storm flooding DR-1798-PR

As of April 21, 2009, as result of the September 21-23-2008 severe storms and flooding event the recovery efforts performed from both the Commonwealth of Puerto Rico and other Federal and Voluntary Agencies have resulted in the following:

• Individual and Household grant (IHP) program - A total of \$29,520,690.08 has been approved under the FEMAIHP. The IHP provides assistance to individuals and families to meet disaster related needs and necessary expenses by insurance, federal, commonwealth or voluntary agency disaster assistance programs. In the Housing Program (HP) out of 35,020 referrals 8,467 were found to be eligible and the amount of \$12,189,397.35 was approved

Recovery Needs:

Recovery Needs:

Severe storms, flooding, (FEMA-1798-DR-PR)

These funds were appropriated under the Consolidated Security Disaster Assistance, and Continuing Appropriations Act 2005, to address mayor disaster declared by the President October 1, 2008.

During the three day period of September 21-23, 2008, parts of Puerto Rico suffered from one of the most catastrophic flooding events of the season to date. The flooding affected many municipalities island wide. The torrential rainfall resulted in severe flooding to rivers, streams, and roads, causing sinkholes, land/mudslides, and structural collapses mainly across the southern half of the island. Specifically, the heaviest rainfall, and most severe effects, occurred across the municipalities of Cabo Rojo,



Guayama, Humacao, Patillas, Ponce, and Yabucoa, where in some locations, totals approaching 30 inches of rainfall fell in a three-day period, ending at 8 am Tuesday, September 23, 2008.

The heavy rainfall and subsequent flooding were a direct result of a large tropical disturbance that moved slowly west across the island. On occasion, tropical disturbances may develop into tropical depressions and, upon further intensification, get named by named by the National Hurricane Center (NHC) as a tropical storm and/or hurricane. While the National Weather Service (NWS) in San Juan and the NHC closely monitored the system for possible organization into a named storm, multiple reconnaissance flights flown through the disturbance revealed no closed, low-level surface circulation, which was needed to satisfy the definition of a tropical depression. It was not until 5 pm Thursday, September 25, 2008 when the system, located about 380 miles north northwest of San Juan, Puerto Rico, was named Tropical Storm Kyle.

The strongest effects of the tropical disturbance were first felt in Puerto Rico on Sunday, September 21, 2008. The most intense rainfall occurred in the 24-hour period starting at 8 am Sunday, September 21, 2008 through 8 am September 22, 2008, with the highest rainfall rates occurring during the overnight hours from sunset on Sunday to sunrise on Monday. The largest rainfall amounts for the 24-hour period ending 8 am Monday, September 22, 2008 were 22.03 inches in Patillas, 20.00 inches in Guayama, 16.00 inches in Cabo Rojo, 14.83 inches in Yabucoa, and 10.81 inches in Ponce. For the combined three-day period, some of these numbers increase further with 29.83 inches in Patillas, 21.86 inches in Yabucoa, 20.52 inches in Ponce, and 17.82 inches in Cabo Rojo. Lesser, but just as significant, amounts, ranging from 5-15 inches of rain, fell across much of the island. The torrential rainfall seen across the island was immediately seen across the extensive river network in Puerto Rico. Some rivers, including the Río Gurabo, saw water levels rise in excess of 25 feet in less than 12 hours. Parts of the island that were spared the worst of the rain included the northern and northwestern coast, were only moderate rain showers were experienced.

The total rainfall amounts recorded from this event are unique in that the 29.83 inches seen in Patillas exceeds the weekly rainfall of 27.13 inches measured in Juana Díaz during the October 1985 flood event. The 24-hour rainfall totals ending at 8 am Monday,e

Recovery Needs:

which encompassed parhe southeastern section of the island, including the municipalities of Patillas and Guayama, exceeded 200-year 24hour rainfall totals. Specifically for Patillas, the recorded rainfall amount approaches the 500-year 24-hour rainfall totals. Along the southwestern section of the island, Cabo Rojo's 24 hour rainfall also exceeded the 100-year return period. Across the southern municipalities of Puerto Rico, Ponce and Yauco's 24-hour rainfall rates exceeded the 10-year 24-hour rainfall totals, Juana Díaz exceeded the 25-year rainfall totals, and Yabucoa, along the southeast coast, exceeded the 25-year rainfall totals.

The resultant flooding had considerable effects on the local population. An estimated 630 people in the affected areas were evacuated to shelters. In addition to structural damage caused by the flood waters, agricultural damage was sustained by coffee, plantains, and other minor crops. In response to the significant flooding, federal authorities issued a disaster declaration for portions of the island.

Intermittent periods of rain persisted across Puerto Rico during the days following the peak flood event, exacerbating conditions in municipalities previously affected by the floods. It was not until the night of September 27th that drier air moved into Puerto Rico.

Accordingly to the allocation method for CDBG Disaster Recovery Enhancement Fund (DREF) each granted state must demonstrate that it will have additional unmet needs toward which disaster recovery CDBG funds can be used after the existing allocations have been exhausted.

Puerto Rico was originally granted with an allocation of \$17,982,887. Our examination concluded that a total of \$899,144.35[1][1] was budgeted for planning and administration costs to be incurred by OCMA and sub grantees. The other \$17,083,742.65 was fully appropriated for eligible activities[2][2]. The OCMA have the evidence to sustain the eligibility of every activity approved to participating municipalities under this appropriation.

Therefore, Puerto Rico is totally qualified for the dollar-for-dollar match for the amount of \$15 million, as explained by HUD's assumptions. The excess of \$15 million (\$2,083,742.65) will be taken into consideration for a proportional distribution of DREF remaining funds. It is necessary to know the available balance of the DREF and the excess for each granted state to be able to specify the final pro-rata share amount that corresponds to Puerto Rico.

The funds appropriated to Puerto Rico will be used for the purposes that qualify as eligible activities and sub grantees further will submit to OCMA under Action Plan Amendment to DRGR. OCMA will consider sub grantees performance, usage and necessity of additional funds for proposal qualification and contract fulfillment. Also will recommend and evaluate any solicitation by participating municipalities submitted for the preparation and establishment of forward-thinking land use plans, buyout programs, individual mitigation measures and modern disaster-resistant building codes.

As required by HUD, with respect to Federal Register Notice 74-FR-41146, the Office of the Commissioner of MunicipalffarhseauteisAcinPf

Recovery Needs:

 ii. Reconstruction of units (including public and other HUD-assisted housing) in the affected areas

 This includes demolishing and rebuilding a housing unit on the same lot in likely the same manner. It also includes replacing an existing substandard manufactured-housing unit with a new or standard manufacturedhousing unit.

Specific Housing Activities Requirements



 V. Housing Rehabilitation- Units to be rehabilitated must comply with Housing Rehabilitation Standards. If housing units that will be rehabilitated are located in flood areas, the recipient's must obtain

and maintain flood insurance, as required under applicable Federal Law. The owner has also a statutory responsibility to notify any transferee of the requirement to obtain and maintain flood insurance.

- Infrastructure Activity Category The municipalities may request CDBG funds for improvement to the municipal infrastructure qualified as right-of-way construction or rehabilitation of the following:
- Flood and Drainage Facilities- This activity refers to the construction or rehabilitation of flood control or irrigation projects (e.g., retention ponds or catch basins).

ii. Sidewalks- this activity refers to the construction or rehabilitation of sidewalks. Sidewalk improvements include the installation of trash receptacles, trees, benches, and lighting.

iii. Street Improvements - this activity refers to the construction or rehabilitation of street projects that may include street drains, storm drains, curb and gutter work, tunnels, bridges, and the installation of street lights and signs.

iv. Water/Sewer Improvements - this category refers to the construction or rehabilitation of water and sewer installation or replacement of water lines, sanitary sewers, storm sewers, and fire hydrants.

All the other items related to the Competitive Allocation on the original recovery plan, remain the same.

AFFORDABLE RENTAL HOUSING ALLOCATION

The affordable rental housing activity requirements on the NOFA to reach the minimum amount of \$1,911,040 have been distributed amonfourteen (14) muncialities tht had requested less than 20% of the Basic Allocatin as of Noveber 7th211. Baseon this parameer,theparticipaing mnicipaliti

Recovery Needs:

Dsater Recovery 2008 and determined to submit and insert the following section at the end of the overall narrative within the DRGR Action Plan:

DEMONSTRATION OF PROJECTED UNMET NEEDS

The participating municipalities will submit to the OCMA a detailed report of projected unmet needs that are related to their respective following qualified activities:

A. Development and adoption of a forward-thinking land-use plan that will guide use of long-term recovery efforts and subsequent land-use decisions throughout the community and that reduces existing or future development in disaster-risk areas; and/or

B. Floodplain or critical fire or seismic hazard area buyouts programs under an optional relocation plan that includes incentives so that families and private sector employers move out of areas at severe risk for a future disaster; and/or

C. Individual mitigation measures (IMM) to improve residential properties and make them less prone to damage. If such activities are incorporated into the sub grantee's rehabilitation or new construction programs generally, the cost increment attributed to IMM will be the amount considered for the additional allocation, not the total construction amount budget; and/or

D. Implementation of modern disaster resistant building codes, including but not limited to, training on new standards and code enforcement.

The unmet needs must be presented in the form of eligible activities and classified by its respective Disaster Recovery Enhancement Fund (DREF) categories. The specific DREF eligible activities adopted and accepted by the OCMA for each category will be:

A. Forward-thinking land-use plan (up to \$13.5 million)

i. Land-use plan that reduces risk for the elaboration and implementation of defined rules, maps and adequate documentation for the establishment of land-use plans that prevents or evade risks of floods, seismic activity, or any other hazardous situations (up to \$4.5 million of final DREF appropriations to PR); and/or

ii. Hazard mitigation plan(s) including the redaction and enacting of documentation for the enforcement of certain process that will provide resources and conditions that will redce rskofazadositutios imiigaedzoes(u

Recovery Needs:

to \$4.5 million of final DREF appropriations to PR); and/or

&ns;&sp;nbsp; iii. Floodplain mapping for design and create maps and related graphics or visual explanations of floodplains so the authorities and communities are acknowledged of their risk (up to \$4.5 million of final DREF appropriations to PR).

B. Buyout program (up to \$21 million of final DREF appropriations to PR)

i. Demolition to tear down any high risk building that actually endanger a community and relieve it from hazards (up to \$2 million of final DREF appropriations to PR); and/or

ii. Acquisition to gain possession of particular properties located on hazardous areas and prevents people of being endangered (up to the \$7.5 million of final DREF appropriations to PR); and/or

iii. Relocation assistance (to buyout applicants into comparable housing) to move individuals or



communities endangered by its actual location to a safe equivalent home, adopting the actual and future state price limits for low-income single and multifamily housing units[3][3] (up to \$10 million of final DREF appropriations to PR); and/or

iv. Project delivery cost incurred in order to complete any buyout transactions (up to \$1.5 million of final DREF appropriations to PR).

C. Individual Mitigation Measures (up to \$12 million of final DREF appropriations to PR)

i. Elevation costs to be incurredor plansr zonewithflodinriskbecase oitsevelup t\$3illin o

Recovery Needs:

final DREF appropriations to PR); and/or

ii. Sump pumps to help in the accumulated water removal and remedy dampness (up to \$500,000 final DREF appropriations to PR); and/or

iii. Portion of drainage projects that reduces flood risk to non-residential properties (up to \$4.5 million of final DREF appropriations to PR); and/or

iv. Landscaping that creates a "defensible space" in a fire-prone area (up to \$1.5 million of final DREF appropriations to PR); and/or

v. Use of building materials that are fire-resistant or flood damage-resistant to prevent high risk of damages (up to \$1 million of final DREF appropriations to PR); and/or

vi. Project delivery costs that can be attributed to an individual mitigation measure (up to \$1.5 million of final DREF appropriations to PR).

D. Modern disaster-resilient building codes (up to \$5.5 million of final DREF appropriations to PR)

i. Hiring of code enforcement officials (up to \$2.5 million of final DREF appropriations to PR); and/or

ii. Development or update of disaster-resilient building codes (up to \$1 million of final DREFapproprations to PR);and/or&nbs;&bs;&nbs;nbsp

Recovery Needs:

iii. Development or updating of zoning, design, or development standards that are disaster-resilient (up to \$1 million of final DREF appropriations to PR); and/or

iv. Training on enforcement of new codes and standards to provide proper training for enforcement officials and related professionals (up to \$1 million of final DREF appropriations to PR).

The final DREF appropriations to Puerto Rico will sum a 100% of total costs to be incurred in the mentioned eligible activities. The OCMA will evaluates and consider every proposal submitted by applicable participating municipalities to distribute the available funds in a correct manner and pursuing an optimum usage of them.

All activities are planned to commence at September 1st, 2010 and must be terminated before June 30th, 2014.

[1][1] \$449,572.31 for OCMA and the remaining amount was distributed to participating municipalities under basic allocation grant. [2][2] None of the activities granted were for flood insurance neither for portion of drainage projects that reduces flood risk to non-residential properties.

[3][3] Revision enacted by law number 42, on 2009. New limits will began on June 26, 2011, as established by law number 66 of 2010.

GOVERNMENT OF PUERTO RICO OFFICE OF THE COMMISSIONER OF MUNICIPAL AFFAIRS ACTION PLAN FOR DISASTER RECOVERY 2008 Substantial Amendment SEVERE STORMS AND FLOODING (1798-DR-PR) GRANT ALLOCATION FOR PUERTO RICO: \$17,982,887 CDBG DISASTER RECOVERY 2008 ACTION PLAN - SUBSTANTIAL AMENDMENT BACKGROUND In 2009 the Department of Housing and Urban Development (HUD), made additional CDBG funds available in specific counties nationwide for disaster relief funding. As administering agency for the CDBG funds, OCAM submitted its first Action Plan for Disaster Recovery Program funding to HUD in Spring 2009. A HUD Notice issued February 13, 2009 (Federal Register /Vol. 74, No. 29) required an affordable rental housing minimum or set-aside per state, and also clearly defined eligible activities as:

"repair, rehabilitation, and reconstruction (including demolition, site clearance and

remediation) of the affordable rental housing stock (including public and other HUD

assisted housing) in the impacted areas where there is a demonstrated need as determined by the Secretary."

With this notice, states were required for the first time to have affordable rental housing as aet-(Federal Rgister/ Vol74, No. 156).&bs; HUDxpets eacgrant



Recovery Needs:

e receiving an allocation to use

the prorated share indicated in the allocation table for affordable rental housing activities published in the Federal Register /Vol. 74, No. 29. In the case of Puerto Rico, the minimum amount established is \$1,911,040.

Priority consideration for all funding allocation under the rental housing program will be to assist otherwise qualifying projects that have sustained damages due to the storms and flooding or secondly that could positively benefit from rehabilitation work involving flood-proofing and related mitigation efforts that would serve to reduce or eliminate the impact of future such incidents.

METHOD OF DISTRIBUTION

Following all the requirements established on the NOFA, the Office of the Commissioner for Municipal Affairs is requesting the inclusion of the affordable rental housing activity to the Basic Allocation of the recovery plan, as follows:

- 1. All the participating municipalities that have not requested at least 20% of their Basic Allocation funds will have to include a new activity towards affordable rental housing on their proposals.
- 2. The municipalities required to include the affordable rental housing activity will have to appropriate no less than \$140,000 for such activity based on 35% of the Basic Allocation per municipality of \$400,000.

3. A. Administration

- The administrative costs will be shared by the state and the municipalities.
 - Administrative costs are available to a maximum of \$17,291.24 per municipality and \$449,572.26 to the State for a total of \$847,270.78 to cover all the expenses related to the management of the grant.

B. Basic Allocation - Grant Size Limit:

- Up to a maximum of \$400,000 per municipality for a total of \$9,200,000.
- Eligible Activities Disaster recovery funds can be used only for (1) Housing, (2) Affordable Rental Housing and (3) Infrastructure activities. Other CDBG eligible uses are not permitted under this plan.
- 1. Housing Activity Category- If the municipality is interested in carrying out housing activities they must comply with the following:
- i. Housing Rehab-rehabilitation of units affected as a direct result of

the disaster(s).

ii. Acquisition of New or Existing unit- to relocate affected low and

moderate income families as a direct result of the disaster(s). ≈bsp;iii. Contruction of New Housing- to replace damaged or destroyed nbsp; &bsp nbsp; units adirectesultof theisaster(

Recovery Needs:

).

- Specific Housing Activities Requirements
- i. Housing Rehabilitation- Units to be rehabilitated must comply with
 - Housing Rehabilitation Standards. If housing units tobe
 - rehabilitated are located in flood areas, the recipient's must obtain and maintain flood insurance, as required under applicable Federal Law. The owner has also a statutory responsibility to notify any transferee of the requirement to obtain and maintain flood insurance.
- ii. Acquisition of Existing Housing must meet Housing Quality Standards - The maximum costs of construction will be in accordance with the HOME program limits established by the Puerto Rico Department of Housing.

iii. Construction of New Housing- The maximum costs of construction will be in accordance with the HOME program limits established by the Puerto Rico Department of Housing. A model plan for a new housing unit should be submitted with a requested proposal.

iv. Land acquisition is not considered under this grant.

- Affordable Rental Housing (including public and other HUD-assisted housing)–A minimum amount is required to be allocated to this activity. The municipality must comply with the following:
- Repair or Rehabilitation of units in the affected areas- it includes the rehabilitation of existing structures, including substantial rehabilitation that would bring the property to meet local stadards ∓nsp; nbsp; & &nbs; &nsp; and buldng cdes.

&bsp;nbsp;&nbs



Recovery Needs:

bsp; \$400,000.00 \$-\$-\$400,000.00 0% \$140,000.00 Santa Isabel \$400,000.00 \$-Yauco \$400,000.00 \$-\$400,000.00 0% \$140,000.00 \$-\$-\$400,000.00 0% \$140,000.00 Sabana Grande \$400,000.00 \$- \$11,379.08 \$388,620.92 3% \$140,000.00 \$400,000.00 \$64,600.00 \$-Maunabo \$335,400.00 16% \$140,000.00 San Germán \$400,000.00 \$111,722.89 \$11,000.00 \$277,277.11 31% Patillas \$400,000.00 \$164,076.83 \$- \$235,923.17 41% Guayanilla \$400,000.00 \$199,493.10 \$-\$200,506.90 50% \$400,000.00 \$170,743.24 \$63,378.00 \$165,878.76 59% Juncos Villalba \$400,000.00 \$276,270.00 \$10,450.00 \$113,280.00 72% \$400,000.00 \$296,250.00 \$-\$103,750.00 Yabucoa 74% \$400,000.00 \$166,978.78 \$133,668.50 \$99,352.72 75% Utuado Salinas \$400,000.00 \$400,000.00 \$- \$-100% San Lorenzo \$400,000.00 \$330,570.00 \$69,430.00 \$-100% \$-OCAM (State) \$-\$-\$-\$9,200,000.00 \$2,180,704.84 \$299,305.58 \$6,719,989.58 27% \$1,960,000.00 Total

Recovery Needs:

s required to include a new activity towards affordable rental housing in their programmatic initiative are as follows:

- 1. Adjuntas
- 2. Arroyo
- 3. Cabo Rojo
- 4. Guánica
- 5. Gurabo
- 6. Humacao
- 7. Lajas
- 8. Las Piedras
- 9. Naguabo
- 10. Ponce
- 11. Santa Isabel
- 12. Yauco
- 13. Sabana Grande
- 14. Maunabo

The following table shows the exercise to determine the municipalities that need to comply with this amendment:

DISASTER RECOVERY 2008 PERFORMANCE (Nov. 7, 2011)

Municipality/ Basic Allocation/ BA Expended/ Requisitions/ Unexpendend BA/ BA Spending / Affordable Renting In-Transit Balance Allocation Level 0% \$140,000.00 Adjuntas \$400,000.00 \$-\$-\$400,000.00 \$400,000.00 0% \$140,000.00 Arroyo \$400,000.00 \$-\$-Cabo Rojo \$400,000.00 \$-\$400,000.00 0% \$140,000.00 \$-\$400,000.00 0% \$140,000.00 \$400,000.00 \$-Guánica \$-0% \$140,000.00 Gurabo \$400,000.00 \$-\$-\$400,000.00 Humacao \$400,000.00 \$-\$-\$400,000.00 0% \$140,000.00 \$400,000.00 \$400,000.00 0% \$140,000.00 \$-Laias \$-\$-Las Piedras \$400,000.00 \$-\$400,000.00 0% \$140,000.00 \$400,000.00 \$-\$-\$400,000.00 0% \$140,000.00 Naguabo &n Ponce

| Overall | This Report Period | To Date |
|---|--------------------|-----------------|
| Total Projected Budget from All Sources | N/A | \$25,055,425.62 |
| Total Budget | \$0.00 | \$25,055,425.62 |
| Total Obligated | \$0.00 | \$15,026,205.62 |
| Total Funds Drawdown | \$779,112.97 | \$1,444,486.56 |
| Program Funds Drawdown | \$779,112.97 | \$1,444,486.56 |
| Program Income Drawdown | \$0.00 | \$0.00 |
| Program Income Received | \$0.00 | \$0.00 |



| Total Funds Expended | \$783,112.96 | \$1,448,486.55 |
|---------------------------------------|--------------|----------------|
| Most Impacted and Distressed Expended | \$0.00 | \$0.00 |
| Match Contributed | \$0.00 | \$0.00 |

Progress Toward Required Numeric Targets

| Requirement Overall Benefit Percentage (Projected) | Target | Actual 83.10% |
|--|----------------|------------------|
| Overall Benefit Percentage (Actual) | | 100.00% |
| Minimum Non-Federal Match | \$0.00 | \$0.00 |
| Limit on Public Services | \$4,497,433.05 | \$0.00 |
| Limit on Admin/Planning | \$5,996,577.40 | \$164,033.64 |
| Limit on Admin | \$1,499,144.35 | \$164,033.64 |
| Most Impacted and Distressed Threshold (Projected) | \$0.00 | \$0.00 |

Overall Progress Narrative:

No substantial program modifications are in consideration as of this quarter. Several municipalities are coordinating and planning their activities, particularly, completing engineering studies and their internal procurement process.

Project Summary

| Project #, Project Title | This Report Period | To Date | |
|--------------------------------------|---------------------------|---------------------------|---------------------------|
| | Program Funds Drawdown | Project Funds Budgeted | Program Funds Drawdown |
| 08-DR-001, INFRASTRUCTURE | \$457,160.95 | \$10,929,165.10 | \$939,424.77 |
| 08-DR-002, HOUSING | \$256,568.04 | \$6,240,997.80 | \$341,028.15 |
| 08-DR-003, ADMINISTRATION | \$45,270.22 | \$449,608.06 | \$115,285.86 |
| 08-DR-004, Local Gov.Administration | \$20,113.76 | \$363,116.04 | \$48,747.78 |
| 08-DR-005, Affordable Rental Housing | \$0.00 | \$0.00 | \$0.00 |
| 08-DR-006, DREF | \$0.00 | \$0.00 | \$0.00 |



Activities

Project # / Title: 08-DR-001 / INFRASTRUCTURE

Grantee Activity Number:08-DR-AB-01-001 AdjuntasActivity Title:DESIGN AND CONSTRUCTION OF ELEVATED
BRIDGE

Activity Category:Activity SConstruction/reconstruction of streetsUnder WayProject Number:Project T08-DR-001INFRASTRProjected Start Date:Projected06/01/201006/01/2014Benefit Type:Complete

Area ()

National Objective:

Low/Mod

Activity Status: Under Way Project Title: INFRASTRUCTURE

Projected End Date: 06/01/2014 Completed Activity Actual End Date:

Responsible Organization:

MUNICIPALITY OF ADJUNTAS

| Overall | Oct 1 thru Dec 31, 2010 | To Date |
|---|-------------------------|--------------|
| Total Projected Budget from All Sources | N/A | \$260,000.00 |
| Total Budget | \$0.00 | \$260,000.00 |
| Total Obligated | \$0.00 | \$400,000.00 |
| Total Funds Drawdown | \$0.00 | \$0.00 |
| Program Funds Drawdown | \$0.00 | \$0.00 |
| Program Income Drawdown | \$0.00 | \$0.00 |
| Program Income Received | \$0.00 | \$0.00 |
| Total Funds Expended | \$0.00 | \$0.00 |
| MUNICIPALITY OF ADJUNTAS | \$0.00 | \$0.00 |
| Most Impacted and Distressed Expended | \$0.00 | \$0.00 |
| Match Contributed | \$0.00 | \$0.00 |

Activity Description:

DESIGN AND CONSTRUCTION OF THE ELEVATED BRIDGE AT GARZAS CENTRO WARD, MUNICIPALITY OF ADJUNTAS.

THIS NEW CONSTRUCTION WILL BE MADE TO PREVENT SERIOUS FLOODING DAMAGE AT THE RESIDENTIAL AREA. WITHOUT THE IMPROVEMENT, THE RESIDENTIAL AREA AT GARZAS WARD WILL CONTINUE WITHOUT PROTECTION. THE GARZAS COMMUNITY IS COMPOSED OF APPROXIMATELY 300 HOUSEHOLDS, ALL OF LOW-MODERATE HOUSING UNITS. ALL OF THEM WILL BE POSITIVELY AFFECTED BY THE PROPOSED PROJECT. THE ELEVATED BRIDGE IS EASIER AND MORE COST EFFECTIVE COMPARED TO THE ELEVATION OF SITE TERRAIN OR ANY OTHER INDIVIDUAL ADJUSTMENT. THIS PROJECT WILL ELIMINATE FLOODING RISK IN THE AREA. THE HOUSING UNITS LOCATED IN THE AREA WILL BE PERMANENTLY SAFE AS A RESULT OF THE NEW BRIDGE. THIS IMPROVEMENT WILL MOTIVATE THE CREATION OF SMALL BUSINESSES THAT CAN SUPPORT ECONOMIC GROWTH IN THE AREA DUE TO THE IMPROVED SAFE ACCESS. THIS ACTIVITY WAS REDUCED BY \$140,000 IN CONFORMITY



Location Description:

PANCHO GONZALEZ SECTOR AT GARZAS CENTRO WARD. PR.522, Km.36.5 Int. MUNICIPALITY OF ADJUNTAS Census Track/Block: 966500(01) Proposed Beneficiaries- Proposed Total=1128 Low=703 Mod=425

Activity Progress Narrative:

Project is in planning process and initial coordination in the Municipality. These projects require an engineering study which has not been completed.

Accomplishments Performance Measures

| | This Report Period | Cumulative Actual Total / Expected |
|----------------------------|--------------------|------------------------------------|
| | Total | Total |
| # of Linear feet of Public | 0 | 0/480 |

Beneficiaries Performance Measures

| Activity Locations Address | City | County | State | Zip | Status / Accept |
|--|------|--------|-------|-----|-----------------|
| Other Funding Sources Budgeted - Detail No Other Match Funding Sources Found | | | | | |
| Other Funding Sources No Other Funding Sources Found Total Other Funding Sources | | | | | Amount |



08-DR-AB-10-001 Cabo Rojo WATER EXTRACTION PLANT

| Activitiy Category: | Activity Status: |
|--|-------------------------------------|
| Construction/reconstruction of water lift stations | Under Way |
| Project Number: | Project Title: |
| 08-DR-001 | INFRASTRUCTURE |
| Projected Start Date: | Projected End Date: |
| 06/01/2010 | 06/01/2014 |
| Benefit Type: Area() | Completed Activity Actual End Date: |
| National Objective: | Responsible Organization: |
| Low/Mod | MUNICIPALITY OF CABO ROJO |

| Overall | Oct 1 thru Dec 31, 2010 | To Date |
|---|-------------------------|--------------|
| Total Projected Budget from All Sources | N/A | \$260,000.00 |
| Total Budget | \$0.00 | \$260,000.00 |
| Total Obligated | \$0.00 | \$400,000.00 |
| Total Funds Drawdown | \$0.00 | \$0.00 |
| Program Funds Drawdown | \$0.00 | \$0.00 |
| Program Income Drawdown | \$0.00 | \$0.00 |
| Program Income Received | \$0.00 | \$0.00 |
| Total Funds Expended | \$0.00 | \$0.00 |
| MUNICIPALITY OF CABO ROJO | \$0.00 | \$0.00 |
| Most Impacted and Distressed Expended | \$0.00 | \$0.00 |
| Match Contributed | \$0.00 | \$0.00 |

Activity Description:

DESIGN AND BUILT A WATER EXTRACTION PLANT TO REDUCE THE RISK OF FLOODING IN APPROXIMATELY 40 HOUSING UNITS. MINIMIZING THE LOSS OF PROPERTY.Cabo Rojo's project is the construction of a water extraction plant. The plant will have the capacity to remove between 8 and 10 million gallons of water daily. This will protect life, property and housing of aproximately 40 families. The municipality also believes that the project will prevent contaminated water from affecting refuges when flooding occurs by removing the water with the water extractor before the water can be contaminated. 08-DR-AB-010-001 is phase one of the project. This activity was reduced by \$140,000 in corformity with the Substantial Amendment to include the Affordable Rental Housing category. (Feb. 2012)

Location Description:

EL ALGIBE SECTOR, COROZO COMMUNITY, LLANOS COSTA WARD, MUNICIPALITY OF CABO ROJO. Census Track/Block: 830600(6) Proposed Beneficiaries: Proposed Total=6809 Low=3405 Mod=3404

Activity Progress Narrative:

Municipality is in the planning and internal coordination process for the project.





Accomplishments Performance Measures

No Accomplishments Performance Measures

Beneficiaries Performance Measures

| Activity Locations | City | County | State | Zip | Status / Accept |
|--|------|--------|-------|-----|-----------------|
| Other Funding Sources Budgeted No Other Match Funding Sources Fou | | | | | |
| Other Funding Sources No Other Funding Sources Found Total Other Funding Sources | | | | | Amount |



08-DR-AB-28-002 Gurabo RETAINING WALL

| Activitiy Category: | Activity Status: |
|---|-------------------------------------|
| Rehabilitation/reconstruction of a public improvement | Under Way |
| Project Number: | Project Title: |
| 08-DR-001 | INFRASTRUCTURE |
| Projected Start Date: | Projected End Date: |
| 06/01/2010 | 06/01/2014 |
| Benefit Type: Area() | Completed Activity Actual End Date: |
| National Objective: | Responsible Organization: |
| Low/Mod | MUNICIPALITY OF GURABO |

| Overall | Oct 1 thru Dec 31, 2010 | To Date |
|---|-------------------------|--------------|
| Total Projected Budget from All Sources | N/A | \$79,330.00 |
| Total Budget | \$0.00 | \$79,330.00 |
| Total Obligated | \$0.00 | \$400,000.00 |
| Total Funds Drawdown | \$0.00 | \$0.00 |
| Program Funds Drawdown | \$0.00 | \$0.00 |
| Program Income Drawdown | \$0.00 | \$0.00 |
| Program Income Received | \$0.00 | \$0.00 |
| Total Funds Expended | \$0.00 | \$0.00 |
| MUNICIPALITY OF GURABO | \$0.00 | \$0.00 |
| Most Impacted and Distressed Expended | \$0.00 | \$0.00 |
| Match Contributed | \$0.00 | \$0.00 |

Activity Description:

The Construction of a retaining wall in Sector Cruz Salinas, to mitigate damages caused by the raining event of September, 21-23, 2008. The raining event of September, 21-23, 2008, caused floods, landslides and the overflow of water bodies. As result several communities were isolated and inaccessible by land. The proposed retaining wall will contribute to reduce damages and losses from future natural disasters. This activity was reduced by \$140,000 in corformity with the Substantial Amendment to include the Affordable Rental Housing category. (Feb. 2012)

Location Description:

MAMEY AND HATO NUEVO WARDS AT THE MUNICIPALITY OF GURABO. Road PR 933, Km. 0.6, Sector Cruz Salinas, Mamey Ward. Census Track/Block: 210501(02) Proposed Beneficiaries: Proposed Total=3896 Low=2193 Mod=1703

Activity Progress Narrative:

Municipality is in the planning and internal coordination process for the project.



Accomplishments Performance Measures

| | This Report Period | Cumulative Actual Total / Expected |
|----------------------------------|--------------------|------------------------------------|
| | Total | Total |
| # of buildings (non-residential) | 0 | 0/0 |

Beneficiaries Performance Measures

| Address | City | County | State | Zip | Status / Accept |
|---|-------------------|--------|-------|-----|-----------------|
| Other Funding Sources | Budgeted - Detail | | | | |
| No Other Match Funding | Sources Found | | | | |
| | | | | | |
| Other Funding Sources | | | | | Amount |
| Other Funding Sources No Other Funding Sources Found | | | | | Amount |



08-DR-AB-28-003 Gurabo RETAINING WALL

| A | cti | vitiy | C | ate | go | ry: |
|---|-----|-------|---|-----|----|-----|
| _ | | | | | | |

Rehabilitation/reconstruction of a public improvement

Project Number: 08-DR-001

Projected Start Date:

06/01/2010

Benefit Type: Area ()

National Objective: Low/Mod Activity Status: Under Way Project Title: INFRASTRUCTURE Projected End Date: 06/01/2014 Completed Activity Actual End Date:

Responsible Organization: MUNICIPALITY OF GURABO

| Overall | Oct 1 thru Dec 31, 2010 | To Date |
|---|-------------------------|-------------|
| Total Projected Budget from All Sources | N/A | \$66,429.00 |
| Total Budget | \$0.00 | \$66,429.00 |
| Total Obligated | \$0.00 | \$0.00 |
| Total Funds Drawdown | \$0.00 | \$0.00 |
| Program Funds Drawdown | \$0.00 | \$0.00 |
| Program Income Drawdown | \$0.00 | \$0.00 |
| Program Income Received | \$0.00 | \$0.00 |
| Total Funds Expended | \$0.00 | \$0.00 |
| MUNICIPALITY OF GURABO | \$0.00 | \$0.00 |
| Most Impacted and Distressed Expended | \$0.00 | \$0.00 |
| Match Contributed | \$0.00 | \$0.00 |

Activity Description:

The Construction of a gabion wall in the Celada Ward on public land, to mitigate damages caused by the raining event of September, 21-23, 2008. The raining event of September, 21-23, 2008 caused landslides and the overflow of the Celada Ward brook. These events caused erosion in the surrounding lands that requires immediate attention. The proposed gabion wall will help to stabilize and regain control of the land along the brook by dissipating the hydraulic energy. This project will also mitigate damages from future raining events that might increase the flow of water bodies.

Location Description:

Celada Ward, Sector Parcelas Nuevas,28 street. Road PR 181, Km. 23.2. Census Track/Block: 210200(02)

Activity Progress Narrative:

Municipality is in the planning and internal coordination process for the project.

Accomplishments Performance Measures

This Report Period Total Cumulative Actual Total / Expected Total



Beneficiaries Performance Measures

No Beneficiaries Performance Measures found.

| Activity Locations | City | County | State | Zip | Status / Accept |
|--|------|--------|-------|-----|-----------------|
| Other Funding Sources Budgeted - No Other Match Funding Sources Fou | | | | | |
| Other Funding Sources No Other Funding Sources Found Total Other Funding Sources | | | | | Amount |

Community Development Systems Disaster Recovery Grant Reporting System (DRGR)



08-DR-AB-28-004 Gurabo RETAINING WALL

| A | cti | V | itiy | Ca | ategory: |
|---|-----|---|------|----|----------|
| _ | | | | | |

Rehabilitation/reconstruction of a public improvement

Project Number:

08-DR-001

Projected Start Date: 06/01/2010

Benefit Type: Area ()

National Objective: Low/Mod Activity Status: Under Way Project Title: INFRASTRUCTURE Projected End Date: 06/01/2014 Completed Activity Actual End Date:

Responsible Organization: MUNICIPALITY OF GURABO

| Overall | Oct 1 thru Dec 31, 2010 | To Date |
|---|-------------------------|-------------|
| Total Projected Budget from All Sources | N/A | \$54,241.00 |
| Total Budget | \$0.00 | \$54,241.00 |
| Total Obligated | \$0.00 | \$0.00 |
| Total Funds Drawdown | \$0.00 | \$0.00 |
| Program Funds Drawdown | \$0.00 | \$0.00 |
| Program Income Drawdown | \$0.00 | \$0.00 |
| Program Income Received | \$0.00 | \$0.00 |
| Total Funds Expended | \$0.00 | \$0.00 |
| MUNICIPALITY OF GURABO | \$0.00 | \$0.00 |
| Most Impacted and Distressed Expended | \$0.00 | \$0.00 |
| Match Contributed | \$0.00 | \$0.00 |

Activity Description:

Construction of a gabion wall in the Celada Ward brook, to stabilize the land and mitigate damages caused by the raining event of September, 21-23, 2008. The raining event of September, 21-23, 2008 caused landslides and the overflow of the Celada Ward brook. These events caused erosion in the surrounding lands that requires immediate attention. The proposed gabion wall will help to stabilize and regain control of the land along the brook by dissipating the hydraulic energy. This project will also mitigate damages from future raining events that might increase the flow of water bodies.

Location Description:

Celada Ward, Sector Parcelas Viejas, 1 street. Road PR 181, Km. 23.4. Census Track/Block: 210200(02)

Activity Progress Narrative:

Municipality is in the planning and internal coordination process for the project.

Accomplishments Performance Measures

This Report Period Total Cumulative Actual Total / Expected Total



Beneficiaries Performance Measures

No Beneficiaries Performance Measures found.

| Activity Locations | City | County | State | Zip | Status / Accept |
|--|------|--------|-------|-----|-----------------|
| Other Funding Sources Budgeted No Other Match Funding Sources Fou | | | | | |
| Other Funding Sources No Other Funding Sources Found Total Other Funding Sources | | | | | Amount |

Community Development Systems Disaster Recovery Grant Reporting System (DRGR)



08-DR-AB-35-001 Juncos STREET RECONSTRUCTION

| Activitiy Category: | Activity Status: |
|--|-------------------------------------|
| Construction/reconstruction of streets | Under Way |
| Project Number: | Project Title: |
| 08-DR-001 | INFRASTRUCTURE |
| Projected Start Date: | Projected End Date: |
| 06/01/2010 | 06/01/2014 |
| Benefit Type: Area() | Completed Activity Actual End Date: |
| National Objective: | Responsible Organization: |
| Low/Mod | MUNICIPALITY OF JUNCOS |
| | |

| Overall | Oct 1 thru Dec 31, 2010 | To Date |
|---|-------------------------|--------------|
| Total Projected Budget from All Sources | N/A | \$200,000.00 |
| Total Budget | \$0.00 | \$200,000.00 |
| Total Obligated | \$0.00 | \$200,000.00 |
| Total Funds Drawdown | \$0.00 | \$0.00 |
| Program Funds Drawdown | \$0.00 | \$0.00 |
| Program Income Drawdown | \$0.00 | \$0.00 |
| Program Income Received | \$0.00 | \$0.00 |
| Total Funds Expended | \$0.00 | \$0.00 |
| MUNICIPALITY OF JUNCOS | \$0.00 | \$0.00 |
| Most Impacted and Distressed Expended | \$0.00 | \$0.00 |
| Match Contributed | \$0.00 | \$0.00 |

Activity Description:

RECONSTRUCTION OF 7,203 LINEAR FEET OF SIDEWALKS AT CEIBA NORTE WARD, MUNICIPALITY OF JUNCOS.In September 2008 the city of Juncos was impacted by unprecidented torrential rainfall produced by a severe storm. The storm caused damage to Ceiba Norte Ward and it has not yet been repaired. Juncos plans to reconstruct 2,196 linear meters of sidewalk and curbs. These repairs will benefit 3,028 residents. Of these residents 60.3% are low and moderate income.

Location Description:

Urbanization Valencia II, Ceiba Norte Ward Proposed Beneficiaries: Proposed Total=3028 Low=2007 Mod=1021 Census Track/Block: 500301(2)

Activity Progress Narrative:

Municipality is in the planning and internal coordination process for the project.

Accomplishments Performance Measures

This Report Period

Total

Cumulative Actual Total / Expected Total



Beneficiaries Performance Measures

| Activity Locations | City | County | State | Zip | Status / Accept |
|--|------|--------|-------|-----|-----------------|
| Other Funding Sources Budgeted No Other Match Funding Sources Fou | | | | | |
| Other Funding Sources No Other Funding Sources Found Total Other Funding Sources | | | | | Amount |





08-DR-AB-39-001 Las Piedras CONSTRUCTION AND RECONSTRUCTION OF GUTTERS

Activitiy Category:

Construction/reconstruction of streets

Project Number:

08-DR-001

Projected Start Date: 06/01/2010

06/01/2010

Benefit Type: Area ()

National Objective: Low/Mod Activity Status: Under Way Project Title: INFRASTRUCTURE Projected End Date: 06/01/2014 Completed Activity Actual End Date:

Responsible Organization: MUNICIPALITY OF LAS PIEDRAS

| Overall Total Projected Budget from All Sources | Oct 1 thru Dec 31, 2010 N/A | To Date \$154,432.57 |
|---|--------------------------------|--------------------------------|
| Total Budget | \$0.00 | \$154,432.57 \$154,432.57 |
| Total Obligated | \$0.00 | \$400,000.00 |
| Total Funds Drawdown | \$0.00 | \$0.00 |
| Program Funds Drawdown | \$0.00 | \$0.00 |
| Program Income Drawdown | \$0.00 | \$0.00 |
| Program Income Received | \$0.00 | \$0.00 |
| Total Funds Expended | \$0.00 | \$0.00 |
| MUNICIPALITY OF LAS PIEDRAS | \$0.00 | \$0.00 |
| Most Impacted and Distressed Expended | \$0.00 | \$0.00 |
| Match Contributed | \$0.00 | \$0.00 |

Activity Description:

The torrential rainfall that occurred from the 21-23 of September, 2008 caused damages in the municipality of Las Piedras. This project is directed at helping the city recover from the disaster and will fulfill the needs that have not been covered by FEMA. There are various sectors within the municipality where severe damage occurred. This project will consist of construction and reconstruction of 4,400 lineal meters of gutters in those sectors. The area to be repaired will serve 7,581 citizens in Las Piedras. This activity was reduced by \$140,000 in corformity with the Substantial Amendment to include the Affordable Rental Housing category. (Feb. 2012)

Location Description:

Collores Ward, Sector Los Bonilla; Collores Ward, Sector Monche Alicea; Montones Ward, Sector Encarnacion Diaz; Quebrada Arenas Ward, Frente al Parque AA Census Track/Block: 190102(1);190102(1);190301(3);190102(2) Proposed Beneficiaries: Proposed Total=7581 Low=5098 Mod=2483

Activity Progress Narrative:

Municipality is in the planning and internal coordination process for the project.



Accomplishments Performance Measures

| | This Report Period | Cumulative Actual Total / Expected |
|----------------------------|--------------------|---|
| | Total | Total |
| # of Linear feet of Public | 0 | 0/25584 |

Beneficiaries Performance Measures

| Activity Locations | City | County | State | Zip | Status / Accept |
|---|------|--------|-------|-----|-----------------|
| Other Funding Sources | | | | | |
| Other Funding Sources No Other Funding Sources Found | | | | | Amount |
| Total Other Funding Sources | | | | | |



08-DR-AB-50-003 Patillas IMPROVEMENT OF BRIDGES IN DIFFERENT WARDS

Activitiy Category:

Construction/reconstruction of streets

Project Number:

08-DR-001

Projected Start Date: 06/01/2010

06/01/2010

Benefit Type: Area ()

National Objective: Low/Mod

Activity Status: Under Way Project Title: INFRASTRUCTURE Projected End Date: 06/01/2014 Completed Activity Actual End Date:

Responsible Organization: Municipality of Patillas

| Overall Total Projected Budget from All Sources | Oct 1 thru Dec 31, 2010 N/A | To Date \$200,000.00 |
|---|--------------------------------|--------------------------------|
| Total Budget | \$0.00 | \$200,000.00 |
| Total Obligated | \$0.00 | \$200,000.00 |
| Total Funds Drawdown | \$0.00 | \$0.00 |
| Program Funds Drawdown | \$0.00 | \$0.00 |
| Program Income Drawdown | \$0.00 | \$0.00 |
| Program Income Received | \$0.00 | \$0.00 |
| Total Funds Expended | \$0.00 | \$0.00 |
| Municipality of Patillas | \$0.00 | \$0.00 |
| Most Impacted and Distressed Expended | \$0.00 | \$0.00 |
| Match Contributed | \$0.00 | \$0.00 |

Activity Description:

The recent economic difficulties have affected the city of Patillas, especially the low and moderate income sector. This situation in addition to the torrential rains that affected Patillas in September of 2008 highlighted and accelerated the deterioration of roads and access infrastructure such as bridges. Patillas plans on rehabilitating bridges in several wards. The improvement of these structures would make the city more accessable and assist in revitalizing the stagnant economy.

Location Description:

Apeadero Ward, Bajo Ward, Cacao Bajo Ward, Jagual Ward, Jagual Ward, Mamey Ward, Marin Ward, Mulas Ward, Munoz Rivera, Los Pollos Ward, Los Rios Ward, Quebrada Arriba Ward Census

Track/Block:290400(1);290300(3);290200(4);290100(2);290200(1);290100(2);290100(2);290100(1);290300(1);290400(1);29010(1);29010(1);

Activity Progress Narrative:

Municipality is in the procurement process.





Accomplishments Performance Measures

| | This Report Period | Cumulative Actual Total / Expected |
|----------------------------|--------------------|------------------------------------|
| | Total | Total |
| # of Linear feet of Public | 0 | 0/1365 |

Beneficiaries Performance Measures

| Activity Locations | City | County | State | Zip | Status / Accept |
|--------------------------------|---------------|--------|-------|-----|-----------------|
| Other Funding Sources | | | | | |
| No Other Match Funding Sources | Sources Found | | | | Amount |
| No Other Funding Sources Found | | | | | |
| Total Other Funding Sources | | | | | |



08-DR-AB-55-001 Sabana Grande REPAVEMENT OF MUNICIPAL STREETS

| Activitiy Category: | Activity Status: |
|--|-------------------------------------|
| Construction/reconstruction of streets | Under Way |
| Project Number: | Project Title: |
| 08-DR-001 | INFRASTRUCTURE |
| Projected Start Date: | Projected End Date: |
| 07/15/2010 | 06/01/2014 |
| Benefit Type: Area() | Completed Activity Actual End Date: |
| National Objective: | Responsible Organization: |
| Low/Mod | SABANA GRANDE |

| Overall | Oct 1 thru Dec 31, 2010 | To Date |
|---|-------------------------|-------------|
| Total Projected Budget from All Sources | N/A | \$11,400.00 |
| Total Budget | \$0.00 | \$11,400.00 |
| Total Obligated | \$0.00 | \$11,400.00 |
| Total Funds Drawdown | \$0.00 | \$0.00 |
| Program Funds Drawdown | \$0.00 | \$0.00 |
| Program Income Drawdown | \$0.00 | \$0.00 |
| Program Income Received | \$0.00 | \$0.00 |
| Total Funds Expended | \$0.00 | \$0.00 |
| MUNICIPALITY OF SABANA GRANDE | \$0.00 | \$0.00 |
| Most Impacted and Distressed Expended | \$0.00 | \$0.00 |
| Match Contributed | \$0.00 | \$0.00 |

Activity Description:

The torrential rainfall caused by a severe storm in September 2008 caused severe damage to the main access road for the residents of Sabana Grande. Sabana Grande's project is to repave the eroded road to ensure the community maintains the use of it and to prevent future access problems.

Location Description:

RAYO WARD AT MUNICIPALITY OF SABANA GRANDE ROAD PR 328,KM 3.6, Census Track/Block: 960400(2) Proposed Beneficiaries: Proposed Total=2631 Low=1561 Mod=1070

Activity Progress Narrative:

Municipality is in the planning and internal coordination process for the project.

Accomplishments Performance Measures

| | This Report Period | Cumulative Actual Total / Expected |
|----------------------------|--------------------|------------------------------------|
| | Total | Total |
| # of Linear feet of Public | 0 | 0/98 |



Beneficiaries Performance Measures

| Activity Locations | City | County | State | Zip | Status / Accept |
|--|------|--------|-------|-----|-----------------|
| Other Funding Sources Budgeted - No Other Match Funding Sources Fou | | | | | |
| Other Funding Sources No Other Funding Sources Found Total Other Funding Sources | | | | | Amount |



08-DR-AB-55-002 Sabana Grande CONSTRUCTION OF STREETS, CHANNEL AND POCETO

Activitiy Category:

Construction/reconstruction of streets

Project Number:

08-DR-001

Projected Start Date:

07/15/2010

Benefit Type: Area ()

National Objective: Low/Mod

Activity Status: Under Way Project Title: INFRASTRUCTURE Projected End Date: 06/01/2014 Completed Activity Actual End Date:

Responsible Organization: SABANA GRANDE

| Overall | Oct 1 thru Dec 31, 2010 | To Date |
|---|-------------------------|-------------|
| Total Projected Budget from All Sources | N/A | \$11,700.00 |
| Total Budget | \$0.00 | \$11,700.00 |
| Total Obligated | \$0.00 | \$11,700.00 |
| Total Funds Drawdown | \$0.00 | \$0.00 |
| Program Funds Drawdown | \$0.00 | \$0.00 |
| Program Income Drawdown | \$0.00 | \$0.00 |
| Program Income Received | \$0.00 | \$0.00 |
| Total Funds Expended | \$0.00 | \$0.00 |
| MUNICIPALITY OF SABANA GRANDE | \$0.00 | \$0.00 |
| Most Impacted and Distressed Expended | \$0.00 | \$0.00 |
| Match Contributed | \$0.00 | \$0.00 |

Activity Description:

The torrential rainfall caused by a severe storm in Sepember 2008 caused significant damage in the municipality of Sabana Grande. This project consists of constructing a poceto of a larger dimension, so that the water flow is improved and flooding damage is prevented in nearby neighborhoods. Pipes and channels to redirect water flow when it is increased will be placed strategically to avoid excessive water accumulation and prevent flooding. These projects will be constructed to benefit the community and to prevent future problems in this area when severe weather occurs.

Location Description:

SUSUA WARD, MUNICIPALITY OF SABANA GRANDE Census Track/Block: 960800(3) Proposed Beneficiaries: Proposed Total=2874 Low=1763 Mod=1011

Activity Progress Narrative:

Municipality is in the planning and internal coordination process for the project.



Accomplishments Performance Measures

| | This Report Period | Cumulative Actual Total / Expected |
|----------------------------|--------------------|---|
| | Total | Total |
| # of Linear feet of Public | 0 | 0/33 |

Beneficiaries Performance Measures

| Activity Locations | City | County | State | Zip | Status / Accept |
|--|------|--------|-------|-----|-----------------|
| Other Funding Sources | | | | | |
| Other Funding Sources No Other Funding Sources Found | | | | | Amount |
| Total Other Funding Sources | | | | | |



08-DR-AB-55-003 Sabana Grande STREET IMPROVEMENT

| Activitiy Category: | Activity Status: |
|--|-------------------------------------|
| Construction/reconstruction of streets | Under Way |
| Project Number: | Project Title: |
| 08-DR-001 | INFRASTRUCTURE |
| Projected Start Date: | Projected End Date: |
| 07/15/2010 | 06/01/2014 |
| Benefit Type: Area() | Completed Activity Actual End Date: |
| National Objective: | Responsible Organization: |
| Low/Mod | SABANA GRANDE |

| Overall | Oct 1 thru Dec 31, 2010 | To Date |
|---|-------------------------|-------------|
| Total Projected Budget from All Sources | N/A | \$46,900.00 |
| Total Budget | \$0.00 | \$46,900.00 |
| Total Obligated | \$0.00 | \$50,700.00 |
| Total Funds Drawdown | \$0.00 | \$0.00 |
| Program Funds Drawdown | \$0.00 | \$0.00 |
| Program Income Drawdown | \$0.00 | \$0.00 |
| Program Income Received | \$0.00 | \$0.00 |
| Total Funds Expended | \$0.00 | \$0.00 |
| MUNICIPALITY OF SABANA GRANDE | \$0.00 | \$0.00 |
| Most Impacted and Distressed Expended | \$0.00 | \$0.00 |
| Match Contributed | \$0.00 | \$0.00 |

Activity Description:

The torrential rainfall caused by a severe storm in September 2008 caused severe damage to infrastructure and roads leaving areas without access in Sabana Grande. This project is to improve water management by constructing sidewalks, curbs and repavement of a road in the Susua Ward. The edge where the curb meets the pavement will be reconstructed to mimimize the effect of erosion. The security of the pedestrians at an adjacent school will be improved with the construction of the sidewalk. These projects will be constructed to benefit the community and to prevent future problems in this area when severe weather occurs.

Location Description:

Carr. 332 km 4.5 ADVENTIST ACADEMY WAY, SUSUA WARD ,SABANA GRANDE Proposed Beneficiaries: Proposed Total=2874 Low=1763 Mod=1011 Census Track/Block= 960800(2,3)

Activity Progress Narrative:

Municipality is in the planning and internal coordination process for the project.





Accomplishments Performance Measures

| | This Report Period | Cumulative Actual Total / Expected |
|----------------------------|--------------------|------------------------------------|
| | Total | Total |
| # of Linear feet of Public | 0 | 0/693 |

Beneficiaries Performance Measures

| Activity Locations | City | County | State | Zip | Status / Accept |
|--|------|--------|-------|-----|-----------------|
| Other Funding Sources | | | | | |
| Other Funding Sources No Other Funding Sources Found | | | | | Amount |
| Total Other Funding Sources | | | | | |



08-DR-AB-55-004 Sabana Grande CONSTRUCTION OF RETAINING WALL

| Activitiy Category: | Activity Status: |
|--|-------------------------------------|
| Construction/reconstruction of streets | Under Way |
| Project Number: | Project Title: |
| 08-DR-001 | INFRASTRUCTURE |
| Projected Start Date: | Projected End Date: |
| 07/15/2010 | 06/01/2014 |
| Benefit Type: Area () | Completed Activity Actual End Date: |
| National Objective: | Responsible Organization: |
| Low/Mod | SABANA GRANDE |

| Overall | Oct 1 thru Dec 31, 2010 | To Date |
|---|-------------------------|-------------|
| Total Projected Budget from All Sources | N/A | \$16,000.00 |
| Total Budget | \$0.00 | \$16,000.00 |
| Total Obligated | \$0.00 | \$25,200.00 |
| Total Funds Drawdown | \$0.00 | \$0.00 |
| Program Funds Drawdown | \$0.00 | \$0.00 |
| Program Income Drawdown | \$0.00 | \$0.00 |
| Program Income Received | \$0.00 | \$0.00 |
| Total Funds Expended | \$0.00 | \$0.00 |
| MUNICIPALITY OF SABANA GRANDE | \$0.00 | \$0.00 |
| Most Impacted and Distressed Expended | \$0.00 | \$0.00 |
| Match Contributed | \$0.00 | \$0.00 |

Activity Description:

The torrential rainfall caused by a severe storm in September 2008 caused a landslide between a municipal road and the a residential area. This compromised the security of the area's residents as well as the drivers on the roadway. There will be a 10 ft. retaining wall constructed on public property to benefit the community and to prevent future incidents in this area when severe weather occurs.

Location Description:

HIGHWAY 368 KM, 3.4 INTERIOR, MOLINA SECTOR, RINCON WARD. SABANA GRANDE. Proposed Beneficiaries: Proposed Total=3948 Low=2431 Mod=1517 Census Ward/Block: 960600(2)

Activity Progress Narrative:

Municipality is in the planning and internal coordination process for the project.

Accomplishments Performance Measures

| | This Report Period | Cumulative Actual Total / Expected |
|----------------------------|--------------------|---|
| | Total | Total |
| # of Linear feet of Public | 0 | 0/66 |



Beneficiaries Performance Measures

| Activity Locations | City | County | State | Zip | Status / Accept |
|--|------|--------|-------|-----|-----------------|
| Other Funding Sources Budgeted - No Other Match Funding Sources Fou | | | | | |
| Other Funding Sources No Other Funding Sources Found Total Other Funding Sources | | | | | Amount |



08-DR-AB-55-005 Sabana Grande STREET IMPROVEMENT

| Activitiy Category: | Activity Status: |
|--|-------------------------------------|
| Construction/reconstruction of streets | Under Way |
| Project Number: | Project Title: |
| 08-DR-001 | INFRASTRUCTURE |
| Projected Start Date: | Projected End Date: |
| 07/15/2010 | 06/01/2014 |
| Benefit Type: Area() | Completed Activity Actual End Date: |
| National Objective: | Responsible Organization: |
| Low/Mod | SABANA GRANDE |

| Overall | Oct 1 thru Dec 31, 2010 | To Date |
|---|-------------------------|-------------|
| Total Projected Budget from All Sources | N/A | \$13,750.00 |
| Total Budget | \$0.00 | \$13,750.00 |
| Total Obligated | \$0.00 | \$40,000.00 |
| Total Funds Drawdown | \$0.00 | \$0.00 |
| Program Funds Drawdown | \$0.00 | \$0.00 |
| Program Income Drawdown | \$0.00 | \$0.00 |
| Program Income Received | \$0.00 | \$0.00 |
| Total Funds Expended | \$0.00 | \$0.00 |
| MUNICIPALITY OF SABANA GRANDE | \$0.00 | \$0.00 |
| Most Impacted and Distressed Expended | \$0.00 | \$0.00 |
| Match Contributed | \$0.00 | \$0.00 |

Activity Description:

The torrential rainfall caused by a severe storm in September 2008 caused severe erosion between a stream and a local residential area in the municipality. After the storm, the area was in danger of becoming damaged by a landslide upon future heavy rains. The municipality of Sabana Grande will be constructing revetment slopes out of 4" slabs of reinforced concrete on public property. This project will prevent future erosion to the affected area.

Location Description:

ORQUIDEA STREET 149 SECTOR MAGINAS, MACHUCHAL WARD. Proposed Beneficiaries: Proposed Total=1334 Low=817 Mod=517 Census Track/Block: 960700(3)

Activity Progress Narrative:

Municipality is in the planning and internal coordination process for the project.

Accomplishments Performance Measures

| | This Report Period | Cumulative Actual Total / Expected |
|----------------------------|--------------------|------------------------------------|
| | Total | Total |
| # of Linear feet of Public | 0 | 0/148 |



Beneficiaries Performance Measures

| Activity Locations | City | County | State | Zip | Status / Accept |
|--|------|--------|-------|-----|-----------------|
| Other Funding Sources Budgeted - Detail No Other Match Funding Sources Found | | | | | |
| Other Funding Sources No Other Funding Sources Found Total Other Funding Sources | | | | | Amount |



08-DR-AB-55-006 Sabana Grande STREET IMPROVEMENT

| Activitiy Category: | Activity Status: |
|--|-------------------------------------|
| Construction/reconstruction of streets | Under Way |
| Project Number: | Project Title: |
| 08-DR-001 | INFRASTRUCTURE |
| Projected Start Date: | Projected End Date: |
| 07/15/2010 | 06/01/2014 |
| Benefit Type: Area() | Completed Activity Actual End Date: |
| National Objective: | Responsible Organization: |
| Low/Mod | SABANA GRANDE |

| Overall | Oct 1 thru Dec 31, 2010 | To Date |
|---|-------------------------|-------------|
| Total Projected Budget from All Sources | N/A | \$17,660.00 |
| Total Budget | \$0.00 | \$17,660.00 |
| Total Obligated | \$0.00 | \$31,700.00 |
| Total Funds Drawdown | \$0.00 | \$0.00 |
| Program Funds Drawdown | \$0.00 | \$0.00 |
| Program Income Drawdown | \$0.00 | \$0.00 |
| Program Income Received | \$0.00 | \$0.00 |
| Total Funds Expended | \$0.00 | \$0.00 |
| MUNICIPALITY OF SABANA GRANDE | \$0.00 | \$0.00 |
| Most Impacted and Distressed Expended | \$0.00 | \$0.00 |
| Match Contributed | \$0.00 | \$0.00 |

Activity Description:

The torrential rainfall caused by a severe storm in September 2008 caused a landslide near a local residential area in the municipality. After the storm, the area was in danger of becoming damaged by a landslide upon future heavy rains. The municipality of Sabana Grande will be constructing revetment slopes out of 4" slabs of reinforced concrete on public property. This project will prevent future erosion to the affected area.

Location Description:

FLAMBOYAN STREET #145A, SECTOR MAGINAS, MACHUCHAL WARD SABANA GRANDE Census Track/Block: 960700(3) Proposed Beneficiaries: Proposed Total=1334 Low=817 Mod=517

Activity Progress Narrative:

Municipality is in the planning and internal coordination process for the project.

Accomplishments Performance Measures

| | This Report Period | Cumulative Actual Total / Expected | | |
|----------------------------|--------------------|------------------------------------|--|--|
| | Total | Total | | |
| # of Linear feet of Public | 0 | 0/98 | | |



Beneficiaries Performance Measures

| Activity Locations | City | County | State | Zip | Status / Accept |
|--|------|--------|-------|-----|-----------------|
| Other Funding Sources Budgeted - Detail No Other Match Funding Sources Found | | | | | |
| Other Funding Sources No Other Funding Sources Found Total Other Funding Sources | | | | | Amount |



08-DR-AB-55-007 Sabana Grande CONSTRUCTION OF RETAINING WALL

| Activitiy Category: | Activity Status: |
|--|-------------------------------------|
| Construction/reconstruction of streets | Under Way |
| Project Number: | Project Title: |
| 08-DR-001 | INFRASTRUCTURE |
| Projected Start Date: | Projected End Date: |
| 07/15/2010 | 06/01/2014 |
| Benefit Type: Area () | Completed Activity Actual End Date: |
| National Objective: | Responsible Organization: |
| Low/Mod | SABANA GRANDE |

| Overall | Oct 1 thru Dec 31, 2010 | To Date |
|---|-------------------------|-------------|
| Total Projected Budget from All Sources | N/A | \$33,900.00 |
| Total Budget | \$0.00 | \$33,900.00 |
| Total Obligated | \$0.00 | \$44,740.00 |
| Total Funds Drawdown | \$0.00 | \$0.00 |
| Program Funds Drawdown | \$0.00 | \$0.00 |
| Program Income Drawdown | \$0.00 | \$0.00 |
| Program Income Received | \$0.00 | \$0.00 |
| Total Funds Expended | \$0.00 | \$0.00 |
| MUNICIPALITY OF SABANA GRANDE | \$0.00 | \$0.00 |
| Most Impacted and Distressed Expended | \$0.00 | \$0.00 |
| Match Contributed | \$0.00 | \$0.00 |

Activity Description:

The torrential rainfall caused by a severe storm in September 2008 caused a landslide near a residential area in the municipality. After the storm, the area was in danger of becoming damaged by a landslide upon future heavy rains. The municipality of Sabana Grande will be constructing revetment slopes with a mattress of fasciones on public property to prevent future erosion to the affected area.

Location Description:

ROAD 121 KM. 6.1 INTERIOR SECTOR PUENTE MAGINAS, MACHUCHAL WARD. Proposed Beneficiaries: Proposed Total=435 Low=293 Mod=142 Census Track/Block: 960800(2)

Activity Progress Narrative:

Municipality is in the planning and internal coordination process for the project.

Accomplishments Performance Measures

| | This Report Period | Cumulative Actual Total / Expected |
|----------------------------|--------------------|------------------------------------|
| | Total | Total |
| # of Linear feet of Public | 0 | 0/98 |



Beneficiaries Performance Measures

| Activity Locations | City | County | State | Zip | Status / Accept |
|--|------|--------|-------|-----|-----------------|
| Other Funding Sources Budgeted - Detail No Other Match Funding Sources Found | | | | | |
| Other Funding Sources No Other Funding Sources Found Total Other Funding Sources | | | | | Amount |



08-DR-AB-55-008 Sabana Grande CONSTRUCTION OF GUTTERS

| Activitiy Category: | Activity Status: |
|--|-------------------------------------|
| Construction/reconstruction of streets | Under Way |
| Project Number: | Project Title: |
| 08-DR-001 | INFRASTRUCTURE |
| Projected Start Date: | Projected End Date: |
| 07/15/2010 | 06/01/2014 |
| Benefit Type: Area() | Completed Activity Actual End Date: |
| National Objective: | Responsible Organization: |
| Low/Mod | SABANA GRANDE |

| Overall | Oct 1 thru Dec 31, 2010 | To Date |
|---|-------------------------|--------------|
| Total Projected Budget from All Sources | N/A | \$39,360.00 |
| Total Budget | \$0.00 | \$39,360.00 |
| Total Obligated | \$0.00 | \$141,360.00 |
| Total Funds Drawdown | \$0.00 | \$0.00 |
| Program Funds Drawdown | \$0.00 | \$0.00 |
| Program Income Drawdown | \$0.00 | \$0.00 |
| Program Income Received | \$0.00 | \$0.00 |
| Total Funds Expended | \$0.00 | \$0.00 |
| MUNICIPALITY OF SABANA GRANDE | \$0.00 | \$0.00 |
| Most Impacted and Distressed Expended | \$0.00 | \$0.00 |
| Match Contributed | \$0.00 | \$0.00 |

Activity Description:

The torrential rainfall caused by a severe storm in September 2008 eroded roadways. This caused the pavement to break apart in a landslide on a section of road in Rincon Ward in Sabana Grande. This project will consist of 1,000 linear meters of gutters and repavement of the affected road. This new construction will be made to prevent serious flooding in the future. Without the construction the residential area will continue to flood limiting access and hindering evacuation. This project will prevent future erosion to the affected roadway. This activity was reduced by \$140,000 in corformity with the Substantial Amendment to include the Affordable Rental Housing category. (Feb. 2012)

Location Description:

CRUZ PAGAN AND GEÑO PAGAN STREEETS, SECTOR CULEBRA , RINCON WARD. Census Track/Block:960300(2) Proposed Beneficiaries: Proposed Total=345 Low=252 Mod=93

Activity Progress Narrative:



| | This Report Period | Cumulative Actual Total / Expected |
|----------------------------|--------------------|---|
| | Total | Total |
| # of Linear feet of Public | 0 | 0/3280 |

Beneficiaries Performance Measures

| Activity Locations | | | | | |
|--------------------------------|-----------------|--------|-------|-----|-----------------|
| Address | City | County | State | Zip | Status / Accept |
| Other Funding Sources Bu | dgeted - Detail | | | | |
| No Other Match Funding Sou | • | | | | |
| Other Funding Sources | | | | | Amount |
| No Other Funding Sources Found | | | | | |
| Total Other Funding Sources | | | | | |



08-DR-AB-55-009 Sabana Grande REPAVEMENT OF ROAD

| Activitiy Category: | Activity Status: |
|--|-------------------------------------|
| Construction/reconstruction of streets | Under Way |
| Project Number: | Project Title: |
| 08-DR-001 | INFRASTRUCTURE |
| Projected Start Date: | Projected End Date: |
| 07/15/2010 | 06/01/2014 |
| Benefit Type: Area() | Completed Activity Actual End Date: |
| National Objective: | Responsible Organization: |
| Low/Mod | SABANA GRANDE |

| Overall | Oct 1 thru Dec 31, 2010 | To Date |
|---|-------------------------|------------|
| Total Projected Budget from All Sources | N/A | \$9,000.00 |
| Total Budget | \$0.00 | \$9,000.00 |
| Total Obligated | \$0.00 | \$9,000.00 |
| Total Funds Drawdown | \$0.00 | \$0.00 |
| Program Funds Drawdown | \$0.00 | \$0.00 |
| Program Income Drawdown | \$0.00 | \$0.00 |
| Program Income Received | \$0.00 | \$0.00 |
| Total Funds Expended | \$0.00 | \$0.00 |
| MUNICIPALITY OF SABANA GRANDE | \$0.00 | \$0.00 |
| Most Impacted and Distressed Expended | \$0.00 | \$0.00 |
| Match Contributed | \$0.00 | \$0.00 |

Activity Description:

The torrential rainfall caused by a severe storm in September 2008 completely destroyed a section of road in Rincon Ward. This project will reconstruct and repave the roadway that was destroyed. This project is for the benefit of the citizens of Sabana Grande and will prevent future damage to the affected roadway when other adverse weather conditions occur.

Location Description:

ROAD 364 Km 4.1, RINCON HOYO, RINCON WARD. Census Track/Block:960600(2) Proposed Beneficiaries: Proposed Total=345 Low=252 Mod=93

Activity Progress Narrative:

Municipality is in the planning and internal coordination process for the project.

Accomplishments Performance Measures

This Report Period Total Cumulative Actual Total / Expected Total



Beneficiaries Performance Measures

| Activity Locations | City | County | State | Zip | Status / Accept |
|--|------|--------|-------|-----|-----------------|
| Other Funding Sources Budgeted No Other Match Funding Sources Fou | | | | | |
| Other Funding Sources No Other Funding Sources Found Total Other Funding Sources | | | | | Amount |





08-DR-AB-56-001 Salinas REPAVEMENT OF ROADS AND STREETS

| Activitiy Category: | Activity Status: |
|--|-------------------------------------|
| Construction/reconstruction of streets | Completed |
| Project Number: | Project Title: |
| 08-DR-001 | INFRASTRUCTURE |
| Projected Start Date: | Projected End Date: |
| 06/01/2010 | 06/01/2014 |
| Benefit Type: Area() | Completed Activity Actual End Date: |
| National Objective: | Responsible Organization: |
| Low/Mod | MUNICIPALITY OF SALINAS |

| Overall | Oct 1 thru Dec 31, 2010 | To Date |
|---|-------------------------|--------------|
| Total Projected Budget from All Sources | N/A | \$400,000.00 |
| Total Budget | \$0.00 | \$400,000.00 |
| Total Obligated | \$0.00 | \$400,000.00 |
| Total Funds Drawdown | \$0.00 | \$400,000.00 |
| Program Funds Drawdown | \$0.00 | \$400,000.00 |
| Program Income Drawdown | \$0.00 | \$0.00 |
| Program Income Received | \$0.00 | \$0.00 |
| Total Funds Expended | \$0.00 | \$400,000.00 |
| MUNICIPALITY OF SALINAS | \$0.00 | \$400,000.00 |
| Most Impacted and Distressed Expended | \$0.00 | \$0.00 |
| Match Contributed | \$0.00 | \$0.00 |

Activity Description:

The torrential rainfall caused by a severe storm in September 2008 accelerated the deterioration of roads in various wards throughout the municipality of Salinas. The project consists of repaving and resurfacing several streets in the Parcelas Vazquez Community in Lapa Ward. The project will restore the quality of life for this municipality in its recovery from the disaster.

Location Description:

LAPA WARD, MUNICIPALITY OF SALINAS Census Track/Block: 952600(2) Proposed Beneficiaries: Proposed Total=2186 Low=1125 Mod=1061

Activity Progress Narrative:

The project was completed in September.

Accomplishments Performance Measures

| | This Report Period | Cumulative Actual Total / Expected |
|----------------------------|--------------------|------------------------------------|
| | Total | Total |
| # of Linear feet of Public | 0 | 27737/110949 |



Beneficiaries Performance Measures

| Activity Locations | City | County | State | Zip | Status / Accept |
|--|------|--------|-------|-----|-----------------|
| Other Funding Sources Budgeted - No Other Match Funding Sources Fou | | | | | |
| Other Funding Sources No Other Funding Sources Found Total Other Funding Sources | | | | | Amount |



08-DR-AB-57-001 San German STREET IMPROVEMENTS

| Activitiy Category: | Activity Status: |
|--|-------------------------------------|
| Construction/reconstruction of streets | Under Way |
| Project Number: | Project Title: |
| 08-DR-001 | INFRASTRUCTURE |
| Projected Start Date: | Projected End Date: |
| 07/15/2010 | 06/01/2014 |
| Benefit Type: Area() | Completed Activity Actual End Date: |
| National Objective: | Responsible Organization: |
| Low/Mod | MUNICIPALITY OF SAN GERMAN |

| Overall | Oct 1 thru Dec 31, 2010 | To Date |
|---|-------------------------|--------------|
| Total Projected Budget from All Sources | N/A | \$356,145.00 |
| Total Budget | \$0.00 | \$356,145.00 |
| Total Obligated | \$0.00 | \$346,054.40 |
| Total Funds Drawdown | \$0.00 | \$0.00 |
| Program Funds Drawdown | \$0.00 | \$0.00 |
| Program Income Drawdown | \$0.00 | \$0.00 |
| Program Income Received | \$0.00 | \$0.00 |
| Total Funds Expended | \$0.00 | \$0.00 |
| MUNICIPALITY OF SAN GERMAN | \$0.00 | \$0.00 |
| Most Impacted and Distressed Expended | \$0.00 | \$0.00 |
| Match Contributed | \$0.00 | \$0.00 |

Activity Description:

The torrential rainfall caused by a severe storm in September 2008 caused erosion and landslides due to the heavy rainfall in the municipality of San German. The project will consist of the construction on public property of 10 retaining walls and a drainage system to prevent further damage and erosion on the roadways. The construction will help to ensure the safety and security of local residents that use the roadways on a daily basis. This is the first and only phase

Location Description:

Guama Ward, Mallo Rodriguez Sector (Rosario Penon), Ancones Ward, Pablado Rosario Ward, Duey Alto Ward, Cotui Ward (Quebrada Honda Sector), Cain Alto Ward (Gambeto Sector), Hoconuco Ward (Camino Mr. Sanchez) Sabana Eneas Ward (Quebrada Dona Trina)

Census

Track/Block:840100(2);840200(1);840700(3);840700(2);840200(2);840200(3);840600(1);840100(1);840200(3);840600(3);840700(3);80070(3);80070(3);80070(3);80070(3

Activity Progress Narrative:



| | This Report Period | Cumulative Actual Total / Expected |
|----------------------------|--------------------|------------------------------------|
| | Total | Total |
| # of Linear feet of Public | 0 | 0/23463 |

Beneficiaries Performance Measures

| Activity Locations | | | | | |
|---|------|--------|-------|-----|-----------------|
| Address | City | County | State | Zip | Status / Accept |
| Other Funding Source No Other Match Funding | • | | | | |
| Other Funding Sources No Other Funding Sources Found | | | | | Amount |
| Total Other Funding Sources | | | | | |



08-DR-AB-57-002 San German STREET IMPROVEMENTS

| Activitiy Category: | Activity Status: |
|--|-------------------------------------|
| Construction/reconstruction of streets | Under Way |
| Project Number: | Project Title: |
| 08-DR-001 | INFRASTRUCTURE |
| Projected Start Date: | Projected End Date: |
| 07/15/2010 | 06/01/2014 |
| Benefit Type: Area() | Completed Activity Actual End Date: |
| National Objective: | Responsible Organization: |
| Low/Mod | MUNICIPALITY OF SAN GERMAN |

| Overall | Oct 1 thru Dec 31, 2010 | To Date |
|---|-------------------------|-------------|
| Total Projected Budget from All Sources | N/A | \$43,855.00 |
| Total Budget | \$0.00 | \$43,855.00 |
| Total Obligated | \$0.00 | \$53,945.60 |
| Total Funds Drawdown | \$0.00 | \$0.00 |
| Program Funds Drawdown | \$0.00 | \$0.00 |
| Program Income Drawdown | \$0.00 | \$0.00 |
| Program Income Received | \$0.00 | \$0.00 |
| Total Funds Expended | \$0.00 | \$0.00 |
| MUNICIPALITY OF SAN GERMAN | \$0.00 | \$0.00 |
| Most Impacted and Distressed Expended | \$0.00 | \$0.00 |
| Match Contributed | \$0.00 | \$0.00 |

Activity Description:

The torrential rainfall caused by a severe storm in September 2008 caused erosion and landslides due to the heavy rainfall in the municipality of San German. The project will consist of the construction of 4 retaining walls on public property to prevent further damage and erosion on the roadways. The construction will help to ensure the safety and security of local residents that use the roadways on a daily basis.

Location Description:

Cain Alto Ward, Ancones Ward, El Coto Ward, Hoconuco Bajo Ward in San German Municipality Census Track/Block: 840100(1);840700(3);340200(4);840500(3) Proposed Beneficiaries: Proposed Total=60 Low=42 Mod=18

Activity Progress Narrative:

Municipality is in the planning and internal coordination process for the project.

Accomplishments Performance Measures

| | This Report Period | Cumulative Actual Total / Expected |
|----------------------------|--------------------|------------------------------------|
| | Total | Total |
| # of Linear feet of Public | 0 | 0/982 |



Beneficiaries Performance Measures

| Activity Locations | City | County | State | Zip | Status / Accept |
|--|------|--------|-------|-----|-----------------|
| Other Funding Sources Budgeted - No Other Match Funding Sources Fou | | | | | |
| Other Funding Sources No Other Funding Sources Found Total Other Funding Sources | | | | | Amount |



08-DR-AB-57-LocalGovAdm San German OVER ALL LOCAL GOV ADM

| Activitiy Category: |
|-----------------------|
| Administration |
| Project Number: |
| 08-DR-001 |
| Projected Start Date: |
| 07/15/2010 |
| Benefit Type: |
| National Objective: |
| N/A |

Activity Status: Under Way Project Title: INFRASTRUCTURE Projected End Date: 06/01/2014 Completed Activity Actual End Date:

Responsible Organization: MUNICIPALITY OF SAN GERMAN

| Overall | Oct 1 thru Dec 31, 2010 | To Date |
|---|-------------------------|-------------|
| Total Projected Budget from All Sources | N/A | \$17,291.24 |
| Total Budget | \$0.00 | \$17,291.24 |
| Total Obligated | \$0.00 | \$17,291.24 |
| Total Funds Drawdown | \$561.00 | \$561.00 |
| Program Funds Drawdown | \$561.00 | \$561.00 |
| Program Income Drawdown | \$0.00 | \$0.00 |
| Program Income Received | \$0.00 | \$0.00 |
| Total Funds Expended | \$561.00 | \$561.00 |
| MUNICIPALITY OF SAN GERMAN | \$561.00 | \$561.00 |
| Most Impacted and Distressed Expended | \$0.00 | \$0.00 |
| Match Contributed | \$0.00 | \$0.00 |

Activity Description:

OVER ALL LOCAL GOVERMENT ADMINISTRATION

Location Description:

MUNICIPALITY OF SAN GERMAN

Activity Progress Narrative:

Office supplies expenses

Accomplishments Performance Measures

No Accomplishments Performance Measures



Beneficiaries Performance Measures

No Beneficiaries Performance Measures found.

Activity Locations

No Activity Locations found.

Other Funding Sources Budgeted - Detail

No Other Match Funding Sources Found

Other Funding Sources No Other Funding Sources Found Total Other Funding Sources Amount



08-DR-AB-66-001 Villalba PLUVIAL SYSTEM IMPROVEMENT

| Activitiy Category: | Activity Status: |
|---|-------------------------------------|
| Construction/reconstruction of water/sewer lines or systems | Under Way |
| Project Number: | Project Title: |
| 08-DR-001 | INFRASTRUCTURE |
| Projected Start Date: | Projected End Date: |
| 06/01/2010 | 06/01/2014 |
| Benefit Type: Area() | Completed Activity Actual End Date: |
| National Objective: | Responsible Organization: |
| Low/Mod | VILLALBA |

| Overall | Oct 1 thru Dec 31, 2010 | To Date |
|---|-------------------------|--------------|
| Total Projected Budget from All Sources | N/A | \$397,779.75 |
| Total Budget | \$0.00 | \$397,779.75 |
| Total Obligated | \$0.00 | \$400,000.00 |
| Total Funds Drawdown | \$0.00 | \$0.00 |
| Program Funds Drawdown | \$0.00 | \$0.00 |
| Program Income Drawdown | \$0.00 | \$0.00 |
| Program Income Received | \$0.00 | \$0.00 |
| Total Funds Expended | \$0.00 | \$0.00 |
| MUNICIPALITY OF VILLALBA | \$0.00 | \$0.00 |
| Most Impacted and Distressed Expended | \$0.00 | \$0.00 |
| Match Contributed | \$0.00 | \$0.00 |

Activity Description:

The torrential rains brought on by a severe weather disturbance in September of 2008 affected the access of hundreds of Villalba residents due to land slides and flooding. The municipality will improve and repair pluvial draining in different wards of Villalba. It will install guard rails, construct retention walls, install pipes, excavate areas and do some repairing. These projects will better the infrastructure and land surrounding to to make it more resistant to the negative effects of future storms and heavy rainfall.

Location Description:

Villalba Ward, Villalba Abajo Ward, Pueblo Ward, Vacas Ward, Villaba Arriba Ward, Hato Puerco Arriba Ward, Caonillas Arriba Ward, Hato Puerco Abajo Ward, Caonillas Abajo Ward

Census

$$\label{eq:spinor} \begin{split} & \text{Track/Block}; 720502(1,2,3); 720400(1,2,3); 720501(1); 720100(1); 720300(1,2); 720501(1,2,3,4); 720400(1,2,3); 720500(1,2,3); 720100(1,2,3); 720100(1,2,3); 720100(1,2,3); 720100(1,2,3); 720100(1); 720300(1,2,3,4); 720300(1,2,3,4); 720100(1); 72030(1); 72030(1); 720300(1)$$

Activity Progress Narrative:



| | This Report Period | Cumulative Actual Total / Expected |
|----------------------------|--------------------|---|
| | Total | Total |
| # of Linear feet of Public | 0 | 0/1124 |

Beneficiaries Performance Measures

| Activity Locations | | | | | |
|---|------|--------|-------|-----|-----------------|
| Address | City | County | State | Zip | Status / Accept |
| Other Funding Sources I No Other Match Funding S | • | | | | |
| Other Funding Sources | | | | | Amount |
| No Other Funding Sources Found | | | | | |
| No Other Funding Sources Found | | | | | |



08-DR-AB-67-001 Yabucoa REHABILITATION OF BRIDGES AND PLUVIAL SYSTEM

Activitiy Category:

Construction/reconstruction of streets

Project Number:

08-DR-001

Projected Start Date:

06/01/2010

Benefit Type: Area ()

National Objective: Low/Mod

Activity Status: Under Way Project Title: INFRASTRUCTURE Projected End Date: 06/01/2014 Completed Activity Actual End Date:

Responsible Organization: MUNICIPALITY OF YABUCOA

| Overall | Oct 1 thru Dec 31, 2010 | To Date |
|---|-------------------------|--------------|
| Total Projected Budget from All Sources | N/A | \$400,000.00 |
| Total Budget | \$0.00 | \$400,000.00 |
| Total Obligated | \$0.00 | \$400,000.00 |
| Total Funds Drawdown | \$0.00 | \$0.00 |
| Program Funds Drawdown | \$0.00 | \$0.00 |
| Program Income Drawdown | \$0.00 | \$0.00 |
| Program Income Received | \$0.00 | \$0.00 |
| Total Funds Expended | \$0.00 | \$0.00 |
| MUNICIPALITY OF YABUCOA | \$0.00 | \$0.00 |
| Most Impacted and Distressed Expended | \$0.00 | \$0.00 |
| Match Contributed | \$0.00 | \$0.00 |

Activity Description:

The city of Yabucoa has several bridges within the municipality that are severely damaged. The torrential rainfall caused by a severe storm in September 2008 exacerbated the problem of the bridges and if they are not repaired it will risk the lives of the families and community members that use them daily. The city of Yabucoa will also be rehabilitating a pluvial system to prevent further damage to infrastructure because of flooding. These projects are to protect the health, security and wellbeing of the community. I of I Phase.

Location Description:

PASEO DE LAS BANDERAS, PUEBLO WARD; SECTOR GUILLERMO NAVARRO, JACANAS WARD;SECTOR JOSE L. MARTES, AGUACATE WARD; AND PARCELAS MARTOREL, LIMONES WARD. YABUCOA. Census Track/Block:9511(1,2);9507(1,2);950600(1);9508(1,2);9508(1,2) Proposed Beneficiaries: Proposed Total=8417 Low=6114 Mod=2303

Activity Progress Narrative:



| | This Report Period | Cumulative Actual Total / Expected |
|----------------------------|--------------------|---|
| | Total | Total |
| # of Linear feet of Public | 0 | 0/1745 |

Beneficiaries Performance Measures

| Activity Locations | | | | | |
|--------------------------------|-----------------|--------|-------|-----|-----------------|
| Address | City | County | State | Zip | Status / Accept |
| Other Funding Sources Bu | dgeted - Detail | | | | |
| No Other Match Funding Sou | • | | | | |
| Other Funding Sources | | | | | Amount |
| No Other Funding Sources Found | | | | | |
| Total Other Funding Sources | | | | | |



08-DR-AB-69-001 Humacao REPAVEMENT OF STREETS AND PLUVIAL IMPROVEMENT

Activitiy Category:

Construction/reconstruction of streets

Project Number:

08-DR-001

Projected Start Date: 06/01/2010

Benefit Type: Area ()

National Objective: Low/Mod Activity Status: Under Way Project Title: INFRASTRUCTURE Projected End Date: 06/01/2014 Completed Activity Actual End Date:

Responsible Organization: MUNICIPALITY OF HUMACAO

| Overall Total Projected Budget from All Sources | Oct 1 thru Dec 31, 2010 N/A | To Date \$260,000.00 |
|---|--------------------------------|--------------------------------|
| Total Budget | \$0.00 | \$260,000.00 |
| Total Obligated | \$0.00 | \$400,000.00 |
| Total Funds Drawdown | \$0.00 | \$0.00 |
| Program Funds Drawdown | \$0.00 | \$0.00 |
| Program Income Drawdown | \$0.00 | \$0.00 |
| Program Income Received | \$0.00 | \$0.00 |
| Total Funds Expended | \$0.00 | \$0.00 |
| MUNICIPALITY OF HUMACAO | \$0.00 | \$0.00 |
| Most Impacted and Distressed Expended | \$0.00 | \$0.00 |
| Match Contributed | \$0.00 | \$0.00 |

Activity Description:

From September 21 to 23 the city of Humacao was impacted by unprecidented torrential rainfall. The areas most severely affected by the storm were Barrio Mabu, Urbanization El Paraiso and Extention Roig. The project is to repave roads in these areas that were damaged by the storm. In addition, a better drainage system will be constructed next to the roads that will have the capacity to handle future natural occurances and prevent damage to the newly repaved streets. This activity was reduced by \$140,000 in corformity with the Substantial Amendment to include the Affordable Rental Housing category. (Feb. 2012)

Location Description:

Mabu Ward, Ext. Roig, Urbanization Paraiso Census Track/Block:180400(2,3) Proposed Beneficiaries: Proposed Total=8526 Low=5619 Mod=2907

Activity Progress Narrative:



| | This Report Period | Cumulative Actual Total / Expected |
|----------------------------|--------------------|---|
| | Total | Total |
| # of Linear feet of Public | 0 | 0/2493 |

Beneficiaries Performance Measures

| Activity Locations | | | | | |
|---|------|--------|-------|-----|-----------------|
| Address | City | County | State | Zip | Status / Accept |
| Other Funding Sources I No Other Match Funding S | • | | | | |
| Other Funding Sources | | | | | Amount |
| No Other Funding Sources Found | | | | | |
| No Other Funding Sources Found | | | | | |



08-DR-AB-71-002 Ponce IMPROVEMENT TO DRAINAGE

| Activitiy Category: | Activity Status: |
|--|-------------------------------------|
| Construction/reconstruction of streets | Under Way |
| Project Number: | Project Title: |
| 08-DR-001 | INFRASTRUCTURE |
| Projected Start Date: | Projected End Date: |
| 07/15/2010 | 06/01/2014 |
| Benefit Type: Area() | Completed Activity Actual End Date: |
| National Objective: | Responsible Organization: |
| Low/Mod | MUNICIPALITY OF PONCE |

| Overall | Oct 1 thru Dec 31, 2010 | To Date |
|---|-------------------------|-------------|
| Total Projected Budget from All Sources | N/A | \$19,700.00 |
| Total Budget | \$0.00 | \$19,700.00 |
| Total Obligated | \$0.00 | \$19,700.00 |
| Total Funds Drawdown | \$0.00 | \$0.00 |
| Program Funds Drawdown | \$0.00 | \$0.00 |
| Program Income Drawdown | \$0.00 | \$0.00 |
| Program Income Received | \$0.00 | \$0.00 |
| Total Funds Expended | \$0.00 | \$0.00 |
| MUNICIPALITY OF PONCE | \$0.00 | \$0.00 |
| Most Impacted and Distressed Expended | \$0.00 | \$0.00 |
| Match Contributed | \$0.00 | \$0.00 |

Activity Description:

The torrential rainfall caused by a severe storm in September 2008 caused two landslides in the Guaraguao Ward in Ponce. This project is to construct a reinforced concrete wall on either side of the roadway covered by a landslide. This will prevent future landslides along the Tierras Buenas municipal road. The second landslide was located next to a water work facility. The project is to construct wing walls along this area to guarantee security for nearby communities. The construction projects will take place on public land. The people that will benefit from these projects are residents with low and moderate income.

Location Description:

TIERRAS BUENAS, ROAD 123 INTERIOR, CORRAL VIEJO SECTOR, GUARAGUAO WARD. PONCE Census Track/Block:72900(1) Proposed Beneficiaries: Proposed Total=687 Low=545 Mod=142

Activity Progress Narrative:



No Accomplishments Performance Measures

Beneficiaries Performance Measures

| Activity Locations | City | County | State | Zip | Status / Accept |
|--|------|--------|-------|-----|-----------------|
| Other Funding Sources Budgeted No Other Match Funding Sources Fou | | | | | |
| Other Funding Sources No Other Funding Sources Found Total Other Funding Sources | | | | | Amount |



08-DR-AB-71-003 Ponce IMPROVEMENT TO DRAINAGE FACILITIES

| Activitiy Category: | Activity Status: |
|--|-------------------------------------|
| Construction/reconstruction of streets | Under Way |
| Project Number: | Project Title: |
| 08-DR-001 | INFRASTRUCTURE |
| Projected Start Date: | Projected End Date: |
| 07/15/2010 | 06/01/2014 |
| Benefit Type: Area() | Completed Activity Actual End Date: |
| National Objective: | Responsible Organization: |
| Low/Mod | MUNICIPALITY OF PONCE |

| Overall | Oct 1 thru Dec 31, 2010 | To Date |
|---|-------------------------|-------------|
| Total Projected Budget from All Sources | N/A | \$32,900.00 |
| Total Budget | \$0.00 | \$32,900.00 |
| Total Obligated | \$0.00 | \$32,900.00 |
| Total Funds Drawdown | \$0.00 | \$0.00 |
| Program Funds Drawdown | \$0.00 | \$0.00 |
| Program Income Drawdown | \$0.00 | \$0.00 |
| Program Income Received | \$0.00 | \$0.00 |
| Total Funds Expended | \$0.00 | \$0.00 |
| MUNICIPALITY OF PONCE | \$0.00 | \$0.00 |
| Most Impacted and Distressed Expended | \$0.00 | \$0.00 |
| Match Contributed | \$0.00 | \$0.00 |

Activity Description:

The torrential rainfall caused by a severe storm in September 2008 caused flooding in the municipality of Ponce. This project will be the construction of a reinforced wall for the "mitigation of the undermining of soil at the roadside caused by the Canas river overflow during the September 2008 rains". The wall will be built to avoid the possibility of accidents involving citizens in the area. The construction will take place on public property and the project will benefit low and moderate income residents of Ponce.

Location Description:

CAMINO VIEJO ROAD 501 INTERIOR AT MAGUEYES WARD, MUNICIPALITY OF PONCE. Census Track/Block:72900(2) Proposed Beneficiaries: Proposed Total=2281 Low=1562 Mod=719

Activity Progress Narrative:





No Accomplishments Performance Measures

Beneficiaries Performance Measures

| Activity Locations | City | County | State | Zip | Status / Accept |
|--|------|--------|-------|-----|-----------------|
| Other Funding Sources Budgeted No Other Match Funding Sources Fou | | | | | |
| Other Funding Sources No Other Funding Sources Found Total Other Funding Sources | | | | | Amount |



08-DR-FC-01-001 Adjuntas DESIGN AND CONSTRUCTION OF BRIDGE

| Activitiy Category: | Activity Status: |
|--|-------------------------------------|
| Construction/reconstruction of streets | Under Way |
| Project Number: | Project Title: |
| 08-DR-001 | INFRASTRUCTURE |
| Projected Start Date: | Projected End Date: |
| 12/31/2012 | 06/01/2014 |
| Benefit Type: Area() | Completed Activity Actual End Date: |
| National Objective: | Responsible Organization: |
| Low/Mod | MUNICIPALITY OF ADJUNTAS |

| Overall | Oct 1 thru Dec 31, 2010 | To Date |
|---|-------------------------|--------------|
| Total Projected Budget from All Sources | N/A | \$400,000.00 |
| Total Budget | \$0.00 | \$400,000.00 |
| Total Obligated | \$0.00 | \$400,000.00 |
| Total Funds Drawdown | \$0.00 | \$0.00 |
| Program Funds Drawdown | \$0.00 | \$0.00 |
| Program Income Drawdown | \$0.00 | \$0.00 |
| Program Income Received | \$0.00 | \$0.00 |
| Total Funds Expended | \$0.00 | \$0.00 |
| MUNICIPALITY OF ADJUNTAS | \$0.00 | \$0.00 |
| Most Impacted and Distressed Expended | \$0.00 | \$0.00 |
| Match Contributed | \$0.00 | \$0.00 |

Activity Description:

DESIGN AND CONSTRUCTION OF THE ELEVATED BRIDGE AT GARZAS CENTRO WARD, MUNICIPALITY OF ADJUNTAS.

THE EXISTING BRIDGE HAS BEEN AFFECTED BY 5 DIFFERENT NATURAL DISASTERS (FEMA 1371, 1136, 931, 1247 AND 1613). THE BRIDGE DOES NOT HAVE ROAD RAILINGS AND IS BUILD IN SUCH WAY THAT IT ALLOWS THE RIVER TO GO OVER IT.

THIS NEW CONSTRUCTION WILL BE MADE TO PREVENT SERIOUS FLOODING DAMAGE AT THE RESIDENTIAL AREA. WITHOUT THE IMPROVEMENT, THE RESIDENTIAL AREA AT GARZAS WARD WILL CONTINUE WITHOUT PROTECTION. THE GARZAS COMMUNITY IS COMPOSED OF APPROXIMATELY 300 HOUSEHOLDS, ALL OF LOW-MODERATE HOUSING UNITS. ALL OF THEM WILL BE POSITIVELY AFFECTED BY THE PROPOSED PROJECT. THE ELEVATED BRIDGE IS EASIER AND COSTLY EFFECTIVE COMPARED TO ELEVATION OF SITE TERRAIN OR ANY OTHER INDIVIDUAL ADJUSTMENT. WILL ELEVADE FLOODING RISK ON THE AREA.THE HOUSING UNITS LOCATED ON THAT AREA WILL BE PERMANENTLY SAFE OF THE ACTUAL RISK. On the other hand allow safe access for the

Location Description:

Census Track: 966500; Block: 01 Pancho González Bridge, Road PR 522, Km. 36.5, Garzas Centro Ward. Proposed Beneficiaries: 941; Low: 620; Mod: 321



Activity Progress Narrative:

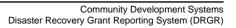
Project is in planning process and initial coordination in the Municipality. These projects require an engineering study which has not been completed.

Accomplishments Performance Measures

| | This Report Period | Cumulative Actual Total / Expected |
|----------------------------|--------------------|---|
| | Total | Total |
| # of Linear feet of Public | 0 | 0/480 |

Beneficiaries Performance Measures

| Activity Locations Address | City | County | State | Zip | Status / Accept |
|--|------|--------|-------|--------|-----------------|
| Other Funding Sources Budgeted - Detail No Other Match Funding Sources Found | | | | | |
| Other Funding Sources No Other Funding Sources Found Total Other Funding Sources | | | | Amount | |





ber: 08-DR-FC-28-004 Gurabo RETAINING WALL

Grantee Activity Number: Activity Title:

Activitiy Category:

Rehabilitation/reconstruction of other non-residential

Project Number: 08-DR-001

Projected Start Date: 06/01/2012

Benefit Type: Area ()

National Objective: Low/Mod Activity Status: Under Way Project Title: INFRASTRUCTURE Projected End Date:

06/01/2014

Completed Activity Actual End Date:

Responsible Organization: MUNICIPALITY OF GURABO

| Overall | Oct 1 thru Dec 31, 2010 | To Date |
|---|-------------------------|-------------|
| Total Projected Budget from All Sources | N/A | \$72,621.10 |
| Total Budget | \$0.00 | \$72,621.10 |
| Total Obligated | \$0.00 | \$0.00 |
| Total Funds Drawdown | \$0.00 | \$0.00 |
| Program Funds Drawdown | \$0.00 | \$0.00 |
| Program Income Drawdown | \$0.00 | \$0.00 |
| Program Income Received | \$0.00 | \$0.00 |
| Total Funds Expended | \$0.00 | \$0.00 |
| MUNICIPALITY OF GURABO | \$0.00 | \$0.00 |
| Most Impacted and Distressed Expended | \$0.00 | \$0.00 |
| Match Contributed | \$0.00 | \$0.00 |

Activity Description:

CONSTRUCTION OF A GABION RETAINING WALL

THE RAINING EVENT OF SEPTEMBER, 21-23, 2008 CAUSED LANDSLIDES, FLOODS AND THE OVERFLOW OF WATER BODIES. THESE EVENTS CAUSED EROSION IN THE SURROUNDING LANDS THAT REQUIRES IMMEDIATE ATTENTION.

THE PROPOSED GABION WALL WILL HELP TO STABILIZE AND REGAIN CONTROL OF THE LAND ALONG THE BROOK BY DISSIPATING THE HYDRAULIC ENERGY OF THE SECTOR MARIA JIMENEZ BROOK. IT WILL ALSO MITIGATE DAMAGES FROM FUTURE RAINING EVENTS THAT MIGHT INCREASE THE FLOW OF WATER BODIES.

Location Description:

Census Tract: 210201; Block: 01 Publicly-owned area Sector Maria Jimenez, Hato Nuevo Ward. Road PR 944 Km. 2.9

Activity Progress Narrative:



| | This Report Period | Cumulative Actual Total / Expected |
|----------------------------------|--------------------|------------------------------------|
| | Total | Total |
| # of buildings (non-residential) | 0 | 0/1 |
| | | |

| | This Report Period | Cumulative Actual Total / Expected |
|-------------------------|--------------------|---|
| | Total | Total |
| # of Housing Units | 0 | 0/0 |
| # of Multifamily Units | 0 | 0/0 |
| # of Singlefamily Units | 0 | 0/0 |

Beneficiaries Performance Measures

| Activity Locations | City | County | State | Zip | Status / Accept |
|--|------|--------|-------|-----|-----------------|
| Other Funding Sources Budgeted - Detail No Other Match Funding Sources Found | | | | | |
| Other Funding Sources No Other Funding Sources Found Total Other Funding Sources | | | | | Amount |



er: 08-DR-FC-28-005 Gurabo RETAINING WALL

Grantee Activity Number: Activity Title:

Activitiy Category:

Rehabilitation/reconstruction of other non-residential

Project Number: 08-DR-001

Projected Start Date: 06/01/2012

Benefit Type: Area ()

National Objective: Low/Mod Activity Status: Under Way Project Title: INFRASTRUCTURE

Projected End Date:

06/01/2014

Completed Activity Actual End Date:

Responsible Organization: MUNICIPALITY OF GURABO

| Overall | Oct 1 thru Dec 31, 2010 | To Date |
|---|-------------------------|-------------|
| Total Projected Budget from All Sources | N/A | \$61,586.00 |
| Total Budget | \$0.00 | \$61,586.00 |
| Total Obligated | \$0.00 | \$0.00 |
| Total Funds Drawdown | \$0.00 | \$0.00 |
| Program Funds Drawdown | \$0.00 | \$0.00 |
| Program Income Drawdown | \$0.00 | \$0.00 |
| Program Income Received | \$0.00 | \$0.00 |
| Total Funds Expended | \$0.00 | \$0.00 |
| MUNICIPALITY OF GURABO | \$0.00 | \$0.00 |
| Most Impacted and Distressed Expended | \$0.00 | \$0.00 |
| Match Contributed | \$0.00 | \$0.00 |

Activity Description:

Construction of retaining wall

The raining event of September, 21-23, 2008 caused landslides, floods and the overflow of water bodies. These events caused erosion in the surrounding lands that requires immediate attention.

The proposed retaining wall will help to stabilize and regain control of the affected land . It will prevent the collapse of a road that runs along the affected area and mitigate damages from future raining events.

Location Description:

Census Tract: 210200; Block: 02 Publicly-owned Area Sector Los Cruz, Celada Ward. Road PR 181 Km. 21

Activity Progress Narrative:

Municipality is in the planning and internal coordination process for the project.

Accomplishments Performance Measures

This Report Period

Total

Cumulative Actual Total / Expected Total



Beneficiaries Performance Measures

No Beneficiaries Performance Measures found.

| Activity Locations | City | County | State | Zip | Status / Accept |
|--|------|--------|-------|-----|-----------------|
| Other Funding Sources Budgeted - Detail No Other Match Funding Sources Found | | | | | |
| Other Funding Sources No Other Funding Sources Found Total Other Funding Sources | | | | | Amount |

Community Development Systems Disaster Recovery Grant Reporting System (DRGR)



08-DR-FC-28-006 Gurabo RETAINING WALL

| Activitiy Category: |
|--|
| Rehabilitation/reconstruction of other non-residential |
| Project Number: |
| 08-DR-001 |
| Projected Start Date: |
| |

06/01/2012

Benefit Type: Area ()

National Objective: Low/Mod Activity Status: Under Way Project Title: INFRASTRUCTURE Projected End Date: 06/01/2014 Completed Activity Actual End Date:

Responsible Organization: MUNICIPALITY OF GURABO

| Overall | Oct 1 thru Dec 31, 2010 | To Date |
|---|-------------------------|-------------|
| Total Projected Budget from All Sources | N/A | \$65,792.90 |
| Total Budget | \$0.00 | \$65,792.90 |
| Total Obligated | \$0.00 | \$0.00 |
| Total Funds Drawdown | \$0.00 | \$0.00 |
| Program Funds Drawdown | \$0.00 | \$0.00 |
| Program Income Drawdown | \$0.00 | \$0.00 |
| Program Income Received | \$0.00 | \$0.00 |
| Total Funds Expended | \$0.00 | \$0.00 |
| MUNICIPALITY OF GURABO | \$0.00 | \$0.00 |
| Most Impacted and Distressed Expended | \$0.00 | \$0.00 |
| Match Contributed | \$0.00 | \$0.00 |

Activity Description:

Construction of retaining wall

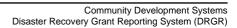
The raining event of September, 21-23, 2008 caused landslides, floods and the overflow of water bodies. These events caused erosion in the surrounding lands that requires immediate attention.

The proposed retaining wall will help to stabilize and regain control of the affected land. It will also prevent the collapse of a house that is located near the affected area and mitigate damages from future raining events.

Location Description:

Tract: 210200 Block: 01 Publicly-owned Area Sector Lomas Verdes, Hato Nuevo Ward. Road PR 944 Km. 0 Hm. 2

Activity Progress Narrative:





| | This Report Period | Cumulative Actual Total / Expected |
|----------------------------------|--------------------|------------------------------------|
| | Total | Total |
| # of buildings (non-residential) | 0 | 0/1 |

Beneficiaries Performance Measures

| Address | City | County | State | Zip | Status / Accept |
|------------------------|-------------------|--------|-------|-----|-----------------|
| Other Funding Sources | Budgeted - Detail | | | | |
| No Other Match Funding | Sources Found | | | | |
| 5 | | | | | |
| Other Funding Sources | | | | | Amount |
| | | | | | Amount |



08-DR-FC-35-001 Juncos STREET IMPROVEMENTS

| Activitiy Category: | Activity Status: |
|--|-------------------------------------|
| Construction/reconstruction of streets | Under Way |
| Project Number: | Project Title: |
| 08-DR-001 | INFRASTRUCTURE |
| Projected Start Date: | Projected End Date: |
| 06/01/2010 | 06/01/2014 |
| Benefit Type: Area() | Completed Activity Actual End Date: |
| National Objective: | Responsible Organization: |
| Low/Mod | MUNICIPALITY OF JUNCOS |

| Overall | Oct 1 thru Dec 31, 2010 | To Date |
|---|-------------------------|--------------|
| Total Projected Budget from All Sources | N/A | \$400,000.00 |
| Total Budget | \$0.00 | \$400,000.00 |
| Total Obligated | \$0.00 | \$200,000.00 |
| Total Funds Drawdown | \$0.00 | \$0.00 |
| Program Funds Drawdown | \$0.00 | \$0.00 |
| Program Income Drawdown | \$0.00 | \$0.00 |
| Program Income Received | \$0.00 | \$0.00 |
| Total Funds Expended | \$0.00 | \$0.00 |
| MUNICIPALITY OF JUNCOS | \$0.00 | \$0.00 |
| Most Impacted and Distressed Expended | \$0.00 | \$0.00 |
| Match Contributed | \$0.00 | \$0.00 |

Activity Description:

The torrential rainfall caused by a severe storm in September 2008 provoked floods and caused damage and losses in Juncos. The project is repaving various roads in the Canta Gallo Sector of Juncos that were damaged by the accelerated erosion caused by the extreme rainfall. The project will provide assistance to 657 families of which 635 are of low and moderate income.

Location Description:

Census Tract: 500200; Block: 02 Mamey Ward Sector Canta Gallo Total Proposed Beneficiaries: 657; Low: 635; Mod: 22

Activity Progress Narrative:

Municipality is in the planning and internal coordination process for the project.

Accomplishments Performance Measures

| | This Report Period | Cumulative Actual Total / Expected |
|----------------------------|--------------------|------------------------------------|
| | Total | Total |
| # of Linear feet of Public | 0 | 0/18314 |



Beneficiaries Performance Measures

| Activity Locations | City | County | State | Zip | Status / Accept |
|--|------|--------|-------|-----|-----------------|
| Other Funding Sources Budgeted - Detail No Other Match Funding Sources Found | | | | | |
| Other Funding Sources No Other Funding Sources Found Total Other Funding Sources | | | | | Amount |



08-DR-FC-36-002 Lajas REHABILITATION OF SEVERELY DAMAGED BRIDGES

Activitiy Category:

Construction/reconstruction of streets

Project Number:

08-DR-001

Projected Start Date:

06/01/2010

Benefit Type: Area ()

National Objective: Low/Mod

Activity Status: Under Way Project Title: INFRASTRUCTURE Projected End Date: 06/01/2014 Completed Activity Actual End Date:

Responsible Organization: MUNICIPALITY OF LAJAS

| Overall | Oct 1 thru Dec 31, 2010 | To Date |
|---|-------------------------|--------------|
| Total Projected Budget from All Sources | N/A | \$400,000.00 |
| Total Budget | \$0.00 | \$400,000.00 |
| Total Obligated | \$0.00 | \$400,000.00 |
| Total Funds Drawdown | \$0.00 | \$0.00 |
| Program Funds Drawdown | \$0.00 | \$0.00 |
| Program Income Drawdown | \$0.00 | \$0.00 |
| Program Income Received | \$0.00 | \$0.00 |
| Total Funds Expended | \$0.00 | \$0.00 |
| MUNICIPALITY OF LAJAS | \$0.00 | \$0.00 |
| Most Impacted and Distressed Expended | \$0.00 | \$0.00 |
| Match Contributed | \$0.00 | \$0.00 |

Activity Description:

REHABILITATION OF TWO SEVERELY DAMAGED BRIDGES AT LAJAS ARRIBA, CANDELARIO AND PARIS WARDS. This project consists of the repair of two existing bridges damaged by the September 21-23 rains and floods in the Lajas Arriba and Candelaria wards. These municipal bridges are severely damaged and present a safety hazard to the citizens that live in the area and those who use the roads to go to work or perform other errands.

Location Description:

Census Tract: 850200; Blocks: 01,02, 03, 04 Census Tract: 850102; Blocks: 01, 04 Publicly-owned Area. LAJAS ARRIBA, CANDELARIO AND PARIS WARDS. Total Proposed Beneficiaries: 6577; Low: 3625; Mod: 2952

Activity Progress Narrative:



No Accomplishments Performance Measures

Beneficiaries Performance Measures

| Activity Locations | City | County | State | Zip | Status / Accept |
|--|------|--------|-------|-----|-----------------|
| Other Funding Sources Budgeted - Detail No Other Match Funding Sources Found | | | | | |
| Other Funding Sources No Other Funding Sources Found Total Other Funding Sources | | | | | Amount |



08-DR-FC-39-002 Las Piedras REPAVEMENT OF STREETS IN DIFFERENT WARDS

Activitiy Category:

Construction/reconstruction of streets

Project Number:

08-DR-001

Projected Start Date:

06/01/2010

Benefit Type: Area ()

National Objective: Low/Mod

Activity Status: Under Way Project Title: INFRASTRUCTURE Projected End Date: 06/01/2014 Completed Activity Actual End Date:

Responsible Organization: MUNICIPALITY OF LAS PIEDRAS

| Overall | Oct 1 thru Dec 31, 2010 | To Date |
|---|-------------------------|--------------|
| Total Projected Budget from All Sources | N/A | \$400,000.00 |
| Total Budget | \$0.00 | \$400,000.00 |
| Total Obligated | \$0.00 | \$400,000.00 |
| Total Funds Drawdown | \$0.00 | \$0.00 |
| Program Funds Drawdown | \$0.00 | \$0.00 |
| Program Income Drawdown | \$0.00 | \$0.00 |
| Program Income Received | \$0.00 | \$0.00 |
| Total Funds Expended | \$0.00 | \$0.00 |
| MUNICIPALITY OF LAS PIEDRAS | \$0.00 | \$0.00 |
| Most Impacted and Distressed Expended | \$0.00 | \$0.00 |
| Match Contributed | \$0.00 | \$0.00 |

Activity Description:

REPAVIMENT OF STREETS IN DIFFERENT WARDS AT THE MUNICIPALITY OF LAS PIEDRAS.

The torrential rainfall that occurred from the 21-23 of September, 2008 caused damages in the municipality of Las Piedras. This project is directed at helping the city recover from the disaster and will fulfill the needs that have not been covered by FEMA. There are several sectors within the municipality where the roads have been severely damaged due to the rain. The project will consist of repaving these extremely damaged sections of road that serves 7,581 citizens.

Location Description:

Census tract: 190102; Blocks: 01, 02 Census tract: 190301; Blocks: 03 Publicly-owned Area Collores Ward Sector Los Bonilla; Collores Ward Sector Monche Alicea; Montones Ward Sector Maldonado; Montones Ward Sector Los Troarios; Montones Ward Sector Encarnacion Diaz; Quebradas Arenas Ward Sector Frente al Parque AA Total Proposed Beneficiaries: 7581; Low: 5098; Mod: 2483

Activity Progress Narrative:

Municipality is currently in a procurement process.



| | This Report Period | Cumulative Actual Total / Expected |
|----------------------------|--------------------|------------------------------------|
| | Total | Total |
| # of Linear feet of Public | 0 | 0/22878 |

Beneficiaries Performance Measures

| Address | City | County | State | Zip | Status / Accept |
|--------------------------------|-------------|--------|-------|-----|-----------------|
| | | | | | |
| Other Funding Sources Budget | ed - Detail | | | | |
| No Other Match Funding Sources | Found | | | | |
| | | | | | |
| Other Funding Sources | | | | | Amount |
| No Other Funding Sources Found | | | | | |
| Total Other Funding Sources | | | | | |
| | | | | | |
| | | | | | |



08-DR-FC-44-002 Maunabo REPAVEMENT OF STREETS

Activitiy Category:

Construction/reconstruction of streets **Project Number:** 08-DR-001 **Projected Start Date:**

06/01/2010

Benefit Type: Area ()

National Objective: Low/Mod Activity Status: Under Way Project Title: INFRASTRUCTURE Projected End Date: 12/31/2012 Completed Activity Actual End Date:

Responsible Organization: Local Goverment, municipality of Maunabo

| Overall | Oct 1 thru Dec 31, 2010 | To Date |
|---|-------------------------|--------------|
| Total Projected Budget from All Sources | N/A | \$400,000.00 |
| Total Budget | \$0.00 | \$400,000.00 |
| Total Obligated | \$0.00 | \$400,000.00 |
| Total Funds Drawdown | \$188,090.95 | \$270,354.77 |
| Program Funds Drawdown | \$188,090.95 | \$270,354.77 |
| Program Income Drawdown | \$0.00 | \$0.00 |
| Program Income Received | \$0.00 | \$0.00 |
| Total Funds Expended | \$188,090.95 | \$270,354.77 |
| MUNICIPALITY OF MAUNABO | \$188,090.95 | \$270,354.77 |
| Most Impacted and Distressed Expended | \$0.00 | \$0.00 |
| Match Contributed | \$0.00 | \$0.00 |

Activity Description:

REPAVIMENT 26,040 LINEAR FEET OF SEVERELY DAMAGED STREETS IN QUEBRADA ARENAS WARD OF MUNICIPALITY OF MAUNABO.

Location Description:

QUEBRADA ARENA WARD (Vista Alegre, La Pica (Interior), El pueblito, Los Sanchez, El Apollo 11, Bao, La Escuelito and Los Acevedo Sectors). Total Proposed Beneficiaries: 2052; Low: 1167; Mod: 885

Activity Progress Narrative:

Construction is in progress. Square meters (sq. m.) of Public Improvement was 4,052.89 sq. m.

Accomplishments Performance Measures

| | This Report Period | Cumulative Actual Total / Expected |
|----------------------------|--------------------|---|
| | Total | Total |
| # of Linear feet of Public | 0 | 0/26040 |



Beneficiaries Performance Measures

| Activity Locations | City | County | State | Zip | Status / Accept |
|--|------|--------|-------|-----|-----------------|
| Other Funding Sources Budgeted - No Other Match Funding Sources Fou | | | | | |
| Other Funding Sources No Other Funding Sources Found Total Other Funding Sources | | | | | Amount |



08-DR-FC-47-002 Naguabo REPAVEMENT OF STREETS

| Activity Status: |
|-------------------------------------|
| Under Way |
| Project Title: |
| INFRASTRUCTURE |
| Projected End Date: |
| 06/01/2014 |
| Completed Activity Actual End Date: |
| Responsible Organization: |
| Municipality of Naguabo |
| |

| Overall | Oct 1 thru Dec 31, 2010 | To Date |
|---|-------------------------|--------------|
| Total Projected Budget from All Sources | N/A | \$247,309.21 |
| Total Budget | \$0.00 | \$247,309.21 |
| Total Obligated | \$0.00 | \$247,309.21 |
| Total Funds Drawdown | \$0.00 | \$0.00 |
| Program Funds Drawdown | \$0.00 | \$0.00 |
| Program Income Drawdown | \$0.00 | \$0.00 |
| Program Income Received | \$0.00 | \$0.00 |
| Total Funds Expended | \$0.00 | \$0.00 |
| Municipality of Naguabo | \$0.00 | \$0.00 |
| Most Impacted and Distressed Expended | \$0.00 | \$0.00 |
| Match Contributed | \$0.00 | \$0.00 |

Activity Description:

REPAVIMENT OF 73,088 LINEAR FEETS OF MUNICIPAL ROADS.

This project consists of the repavement of Municpal roads heavily deteriorated and affected by the rainfaills of September 21-23, 2008. The streets are municipal streets and are the main access roads for the residents of Naguabo. The municipality has repaired these roadways in an attempt to control the deterioration. However, the deterioration of the roadway was accelerated due to the torrential rainfall that fell in September. Many of the roadways to be repaired are located in communities that were isolated as a result of the storm.

Location Description:

Census tract: 170100; Blocks: 01, 03, 04 Census tract: 170300; Blocks: 04 Census tract: 170200 Blocks: 01,02 Publicly-owned Area. Mariana Ward, Duque Ward, Maizales Ward, Hucares Ward, Rio Blanco Ward Total Proposed Beneficiaries: 8394; Low: 6017; Mod: 2377

Activity Progress Narrative:

Municipality is in the planning and internal coordination process for the project.



| | This Report Period | Cumulative Actual Total / Expected |
|----------------------------|--------------------|------------------------------------|
| | Total | Total |
| # of Linear feet of Public | 0 | 0/73088 |

Beneficiaries Performance Measures

| Activity L | ocations |
|------------|----------|
|------------|----------|

| Address | City | County | State | Zip | Status / Accept |
|--------------------------------|-------------|--------|-------|-----|-----------------|
| | | | | | |
| Other Funding Sources Budget | ed - Detail | | | | |
| No Other Match Funding Sources | Found | | | | |
| | | | | | |
| Other Funding Sources | | | | | Amount |
| No Other Funding Sources Found | | | | | |
| Total Other Funding Sources | | | | | |
| | | | | | |
| | | | | | |



08-DR-FC-50-002 Patillas REPAVEMENT OF MUNICIPAL STREETS AND ROADS

Activitiy Category:

Construction/reconstruction of streets

Project Number:

08-DR-001

Projected Start Date: 06/01/2010

Benefit Type: Area ()

National Objective: Low/Mod Activity Status: Under Way Project Title: INFRASTRUCTURE Projected End Date: 06/01/2014 Completed Activity Actual End Date:

Responsible Organization: Municipality of Patillas

| Overall Total Projected Budget from All Sources | Oct 1 thru Dec 31, 2010 N/A | To Date \$400.000.00 |
|---|--------------------------------|--------------------------------|
| Total Budget | \$0.00 | \$400,000.00 |
| Total Obligated | \$0.00 | \$399,964.20 |
| Total Funds Drawdown | \$176,448.99 | \$176,448.99 |
| Program Funds Drawdown | \$176,448.99 | \$176,448.99 |
| Program Income Drawdown | \$0.00 | \$0.00 |
| Program Income Received | \$0.00 | \$0.00 |
| Total Funds Expended | \$176,448.99 | \$176,448.99 |
| Municipality of Patillas | \$176,448.99 | \$176,448.99 |
| Most Impacted and Distressed Expended | \$0.00 | \$0.00 |
| Match Contributed | \$0.00 | \$0.00 |

Activity Description:

REPAVIMENT OF 107,479 LINEAR FEET OF MUNICIPAL STREETS AND ROADS AT DIFFERENT WARDS. MUNICIPALITY OF PATILLAS.

The project consists of repaving roads in 14 communities throughout the city of Patillas. The project will provide assistance to 7,420 residents. The objective of Patillas is to better the infrastructure available to its low and moderate income residents and to prevent additional deterioration caused by atmospheric events such as the storm of September 2008

Location Description:

Census Tract: 290100; Blocks: 1,2, 4 Census Tract: 290300; Blocks: 1, 3 Census Tract: 290200; Blocks: 1,2 Cacao Bajo Ward, Pollos Ward, Marin Ward, Munoz Rivera Ward, Jagual Ward, Mulas Ward, Quebreada Arriba Ward, Apeadero Ward, Jacaboa Ward, Los Rios Ward, Mamey Ward, Pueblo Ward, Cacao Alto Ward, Bajos Ward Proposed Beneficiaries: 7420; Low: 4670; Mod: 2750

Activity Progress Narrative:

Repavement work began.



| | This Report Period | Cumulative Actual Total / Expected |
|----------------------------|--------------------|------------------------------------|
| | Total | Total |
| # of Linear feet of Public | 0 | 0/107479 |

Beneficiaries Performance Measures

No Beneficiaries Performance Measures found.

Activity Locations

No Activity Locations found.

Other Funding Sources Budgeted - Detail

No Other Match Funding Sources Found

Other Funding Sources

No Other Funding Sources Found Total Other Funding Sources



08-DR-FC-58-002 San Lorenzo RECONSTRUCTION OF SIDEWALKS

| Activitiy Category: | Activity Status: |
|--|-------------------------------------|
| Construction/reconstruction of streets | Under Way |
| Project Number: | Project Title: |
| 08-DR-001 | INFRASTRUCTURE |
| Projected Start Date: | Projected End Date: |
| 06/01/2010 | 06/01/2014 |
| Benefit Type: Area () | Completed Activity Actual End Date: |
| National Objective: | Responsible Organization: |
| Low/Mod | MUNICIPALITY OF SAN LORENZO |

| Overall | Oct 1 thru Dec 31, 2010 | To Date |
|---|-------------------------|--------------|
| Total Projected Budget from All Sources | N/A | \$400,000.00 |
| Total Budget | \$0.00 | \$400,000.00 |
| Total Obligated | \$0.00 | \$400,000.00 |
| Total Funds Drawdown | \$92,621.01 | \$92,621.01 |
| Program Funds Drawdown | \$92,621.01 | \$92,621.01 |
| Program Income Drawdown | \$0.00 | \$0.00 |
| Program Income Received | \$0.00 | \$0.00 |
| Total Funds Expended | \$92,621.00 | \$92,621.00 |
| MUNICIPALITY OF SAN LORENZO | \$92,621.00 | \$92,621.00 |
| Most Impacted and Distressed Expended | \$0.00 | \$0.00 |
| Match Contributed | \$0.00 | \$0.00 |

Activity Description:

DEMOLITION AND RECONSTRUCTION OF 2,072 LINEAR FEET OF SIDEWALKS AT PUEBLO AND HATO WARDS. The Municipality of San Lorenzo will demolish and reconstruct 3,460 square meters of sidewalks. This project will bene fit 5,663 residents in the urban area. This project will create a better environment by making it safer for the use of pedestrians in San Lorenzo.

Location Description:

Census Tract: 220200; Blocks: 01, 02 Census Tract: 220300; Blocks: 01,03 PUEBLO AND HATO WARDS Proposed Beneficiaries: 5663; Low: 3743; Mod: 1920

Activity Progress Narrative:

Municipality continues the demolition and reconstruction of 3,460 square feet of sidewalk.

Accomplishments Performance Measures

This Report Period Total Cumulative Actual Total / Expected Total



Beneficiaries Performance Measures

| Activity Locations | City | County | State | Zip | Status / Accept |
|--|------|--------|-------|-----|-----------------|
| Other Funding Sources Budgeted - No Other Match Funding Sources Fou | | | | | |
| Other Funding Sources No Other Funding Sources Found Total Other Funding Sources | | | | | Amount |





08-DR-FC-60-001 Santa Isabel REPAVEMENT OF STREETS

| Activity Status: |
|-------------------------------------|
| Under Way |
| Project Title: |
| INFRASTRUCTURE |
| Projected End Date: |
| 06/01/2014 |
| Completed Activity Actual End Date: |
| Responsible Organization: |
| SANTA ISABEL |
| |

| Overall | Oct 1 thru Dec 31, 2010 | To Date |
|---|-------------------------|--------------|
| Total Projected Budget from All Sources | N/A | \$400,000.00 |
| Total Budget | \$0.00 | \$400,000.00 |
| Total Obligated | \$0.00 | \$400,000.00 |
| Total Funds Drawdown | \$0.00 | \$0.00 |
| Program Funds Drawdown | \$0.00 | \$0.00 |
| Program Income Drawdown | \$0.00 | \$0.00 |
| Program Income Received | \$0.00 | \$0.00 |
| Total Funds Expended | \$0.00 | \$0.00 |
| MUNICIPALITY OF SANTA ISABEL | \$0.00 | \$0.00 |
| Most Impacted and Distressed Expended | \$0.00 | \$0.00 |
| Match Contributed | \$0.00 | \$0.00 |

Activity Description:

REPAVIMENT OF MUNICIPAL ROADS AT SANTA ISABEL.

STREETS BEING ADDRESSED WILL BE PAVED OR RESURFACED, AND OTHER IMPROVEMENTS WILL BE MADE TO PREVENT SERIOUS FLOODING IN THE FUTURE.

WITHOUT THE IMPROVEMENTS, SANTA ISABEL RESIDENTIAL AREA WILL CONTINUE TO FLOOD AND LIMITING ACCESS.

The torrential rainfall caused by a severe storm in September 2008 accelerated the deterioration of roads in various wards throughout the municipality of Santa Isabel. The affected roads are main access roads for the residents. This project will consist of repaving the municipal roads that were severely damaged and affected by the rainfalls of the storm. The project will be of benefit to residents of low and moderate income.

Location Description:

Census Tract: 953600; Blocks: 01, 02, 03 JAUCA I,DESCALABRADO AND FELICIA II WARDS, SANTA ISABEL. Total Proposed Beneficiaries: 5363; Low: 3006; Mod: 2357

Activity Progress Narrative:

Municipality began the procurement process.



| | This Report Period | Cumulative Actual Total / Expected |
|----------------------------|--------------------|---|
| | Total | Total |
| # of Linear feet of Public | 0 | 0/10666 |

Beneficiaries Performance Measures

| Address | City | County | State | Zip | Status / Accept |
|-----------------------------------|------------|--------|-------|-----|-----------------|
| Other Funding Sources Budgeted | h - Dotail | | | | |
| | | | | | |
| No Other Match Funding Sources Fo | ound | | | | |
| | | | | | |
| Other Funding Sources | | | | | Amount |
| No Other Funding Sources Found | | | | | |
| Total Other Funding Sources | | | | | |
| | | | | | |
| | | | | | |



Activitiy Category:

Construction/reconstruction of water/sewer lines or systems

Project Number: 08-DR-001

Projected Start Date: 06/01/2010

Benefit Type: Area ()

National Objective: Low/Mod

Activity Status: Under Way Project Title: INFRASTRUCTURE Projected End Date: 06/01/2014 Completed Activity Actual End Date:

Responsible Organization: MUNICIPALITY OF UTUADO

| Overall | Oct 1 thru Dec 31, 2010 | To Date |
|---|-------------------------|--------------|
| Total Projected Budget from All Sources | N/A | \$247,309.21 |
| Total Budget | \$0.00 | \$247,309.21 |
| Total Obligated | \$0.00 | \$247,309.21 |
| Total Funds Drawdown | \$0.00 | \$0.00 |
| Program Funds Drawdown | \$0.00 | \$0.00 |
| Program Income Drawdown | \$0.00 | \$0.00 |
| Program Income Received | \$0.00 | \$0.00 |
| Total Funds Expended | \$0.00 | \$0.00 |
| MUNICIPALITY OF UTUADO | \$0.00 | \$0.00 |
| Most Impacted and Distressed Expended | \$0.00 | \$0.00 |
| Match Contributed | \$0.00 | \$0.00 |

Activity Description:

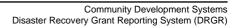
IMPROVEMENT PLUVIAL INFRASTRUCTURE AND UNDERGOUND IN DIFFERENT WARDS OF UTUADO. THE RESIDENTIAL AREA BEING ADRESSED FRECUENTLY FLOODS DUE TO INADEQUATE STORM DRAINS.THIS ACTIVITY CONSISTS OF UPGRADING CURRENT PLUVIAL FACILITIES TO BETTER HANDLE STORM WATER RUNOFF. The torrential rains brought on by a severe weather disturbance in September 2008 affected the pluvial infrastructure in Caonillas Arriba Ward in the municipality of Utuado. This project will improve the pluvial infrastructure system. In addition, retaining walls and head walls will be constructed to prevent the effects of flooding. To complete the project the municipality will also repave at the sites.

Location Description:

Census Tract: 956900; Block: 03 CAONILLAS ARRIBA WARDS, MUNICIPALITY OF UTUADO. Proposed Beneficiaries: 1334; Low: 911; Mod: 423

Activity Progress Narrative:

Municipality is in the planning and internal coordination process for the project.





| | This Report Period | Cumulative Actual Total / Expected |
|----------------------------|--------------------|---|
| | Total | Total |
| # of Linear feet of Public | 0 | 0/11588 |

Beneficiaries Performance Measures

| Activity Locations | | | | | |
|--------------------------------|-----------------|--------|-------|-----|-----------------|
| Address | City | County | State | Zip | Status / Accept |
| Other Funding Sources Bu | dgeted - Detail | | | | |
| No Other Match Funding Sou | rces Found | | | | |
| Other Funding Sources | | | | | Amount |
| No Other Funding Sources Found | | | | | |
| Total Other Funding Sources | | | | | |



08-DR-FC-66-001 Villalba PAVEMENT AND ROAD IMPROVEMENT

| Activitiy Category: | Activity Status: |
|--|-------------------------------------|
| Construction/reconstruction of streets | Under Way |
| Project Number: | Project Title: |
| 08-DR-001 | INFRASTRUCTURE |
| Projected Start Date: | Projected End Date: |
| 06/01/2010 | 06/01/2014 |
| Benefit Type: Area() | Completed Activity Actual End Date: |
| National Objective: | Responsible Organization: |
| Low/Mod | VILLALBA |

| Overall | Oct 1 thru Dec 31, 2010 | To Date |
|---|-------------------------|--------------|
| Total Projected Budget from All Sources | N/A | \$400,000.00 |
| Total Budget | \$0.00 | \$400,000.00 |
| Total Obligated | \$0.00 | \$400,000.00 |
| Total Funds Drawdown | \$0.00 | \$0.00 |
| Program Funds Drawdown | \$0.00 | \$0.00 |
| Program Income Drawdown | \$0.00 | \$0.00 |
| Program Income Received | \$0.00 | \$0.00 |
| Total Funds Expended | \$0.00 | \$0.00 |
| MUNICIPALITY OF VILLALBA | \$0.00 | \$0.00 |
| Most Impacted and Distressed Expended | \$0.00 | \$0.00 |
| Match Contributed | \$0.00 | \$0.00 |

Activity Description:

PAVE, REPAIR AND IMPROVE ROADS AND PLUVIAL DRAINAGE IN DIFFERENT WARDS OF THE MUNICIPALITY. THE TORRENTIAL RAINS BROUGHT ON BY A SEVERE WEATHER DISTURBANCE IN SEPTEMBER 2008 CAUSED ASPHALT TO BE ERODED AND DAMAGED IN VARIOUS SECTORS THROUGHOUT THE MUNICIPALITY OF VILLALBA. THIS PROJECT CONSISTS IN THE REPAIR AND IMPROVEMENT OF RURAL ROADS, CLEANING AND GRUBBING, REPLACEMENT OF ROADWAY BASE WITH A-2-4 COURSE MATERIAL AND ASPHAL PAVIMENT TYPE VB SURFACE 2 INCH THICKNESS.THE MUNICIPALITY WILL REPAVE THE ROADS IN THE SECTIONS THAT WERE DAMAGED BY THE RAINFALL. THE PROJECT WILL BE OF BENEFIT TO RESIDENTS OF LOW AND MODERATE INCOME.

Location Description:

Census Tract: 720502; Blocks: 01, 02 Census Tract: 720100; Blocks: 01,02,03,04 Census Tract: 720300; Blocks: 01,02,03,04 Census Tract: 720501; Blocks: 01,02,03,04 Census Tract: 720400; Blocks: 01,02,03,04 Villalba Ward, Villalba Abajo Ward, Vacas Ward, Villalba Arriba Ward, Hato Puerco Arriba Ward, Caonillas Arriba Ward Total Proposed Beneficiaries: 19883; Low: 12201; Mod: 7682





Activity Progress Narrative:

Municipality is in the planning and internal coordination process for the project.

Accomplishments Performance Measures

| | This Report Period | Cumulative Actual Total / Expected |
|----------------------------|--------------------|---|
| | Total | Total |
| # of Linear feet of Public | 0 | 0/11680 |

Beneficiaries Performance Measures

| Activity Locations | City | County | State | Zip | Status / Accept |
|--|------|--------|-------|-----|-----------------|
| Other Funding Sources Budgeted No Other Match Funding Sources Fo | | | | | |
| Other Funding Sources No Other Funding Sources Found Total Other Funding Sources | | | | | Amount |



08-DR-FC-67-002 Yabucoa REHABILITATION OF BRIDGES

| Activitiy Category: | Activity Status: |
|--|-------------------------------------|
| Construction/reconstruction of streets | Under Way |
| Project Number: | Project Title: |
| 08-DR-001 | INFRASTRUCTURE |
| Projected Start Date: | Projected End Date: |
| 06/01/2010 | 06/01/2014 |
| Benefit Type: Area() | Completed Activity Actual End Date: |
| National Objective: | Responsible Organization: |
| Low/Mod | MUNICIPALITY OF YABUCOA |

| Overall | Oct 1 thru Dec 31, 2010 | To Date |
|---|-------------------------|--------------|
| Total Projected Budget from All Sources | N/A | \$400,000.00 |
| Total Budget | \$0.00 | \$400,000.00 |
| Total Obligated | \$0.00 | \$400,000.00 |
| Total Funds Drawdown | \$0.00 | \$0.00 |
| Program Funds Drawdown | \$0.00 | \$0.00 |
| Program Income Drawdown | \$0.00 | \$0.00 |
| Program Income Received | \$0.00 | \$0.00 |
| Total Funds Expended | \$0.00 | \$0.00 |
| MUNICIPALITY OF YABUCOA | \$0.00 | \$0.00 |
| Most Impacted and Distressed Expended | \$0.00 | \$0.00 |
| Match Contributed | \$0.00 | \$0.00 |

Activity Description:

The city of Yabucoa has several bridges within the municipality that are severely damaged. The torrential rainfall caused by a severe storm in September 2008 exacerbated the problem of the bridges and if they are not repaired it will risk the lives of the families and community members that use them daily. These projects are to protect the health, security and wellbeing of the community. They will assist the municipality in its recovery from the disaster.

Location Description:

SECTOR HERRADURA, SECTOR EL VEINTE PRIMERO, SECTOR EL VEINTE FINAL, GUAYABOTA WARD; SECTOR SODOMA, SECTOR VIEQUES, CALABAZA WARD. MUNICIPALITY OF YABUCOA. Census Track/Block: 9508(2);9508(3);950700(1);950700(1);950700(1) Proposed Beneficiaries: Proposed Total=7051 Low=5049 Mod=2002

Activity Progress Narrative:

Municipality is in the planning and internal coordination process for the project.

Accomplishments Performance Measures

This Report Period Total Cumulative Actual Total / Expected Total



Beneficiaries Performance Measures

No Beneficiaries Performance Measures found.

| Activity Locations | City | County | State | Zip | Status / Accept |
|--|------|--------|-------|-----|-----------------|
| Other Funding Sources Budgeted No Other Match Funding Sources Fou | | | | | |
| Other Funding Sources No Other Funding Sources Found Total Other Funding Sources | | | | | Amount |

Community Development Systems Disaster Recovery Grant Reporting System (DRGR)





08-DR-FC-68-001 Yauco DESIGN AND CONSTRUCTION OF BRIDGE

| Activitiy Category: | Activity Status: |
|--|-------------------------------------|
| Construction/reconstruction of streets | Under Way |
| Project Number: | Project Title: |
| 08-DR-001 | INFRASTRUCTURE |
| Projected Start Date: | Projected End Date: |
| 06/01/2010 | 06/01/2014 |
| Benefit Type: Area() | Completed Activity Actual End Date: |
| National Objective: | Responsible Organization: |
| Low/Mod | MUNICIPALITY OF YAUCO |

| Overall | Oct 1 thru Dec 31, 2010 | To Date |
|---|-------------------------|--------------|
| Total Projected Budget from All Sources | N/A | \$156,001.85 |
| Total Budget | \$0.00 | \$156,001.85 |
| Total Obligated | \$0.00 | \$266,000.00 |
| Total Funds Drawdown | \$0.00 | \$0.00 |
| Program Funds Drawdown | \$0.00 | \$0.00 |
| Program Income Drawdown | \$0.00 | \$0.00 |
| Program Income Received | \$0.00 | \$0.00 |
| Total Funds Expended | \$0.00 | \$0.00 |
| MUNICIPALITY OF YAUCO | \$0.00 | \$0.00 |
| Most Impacted and Distressed Expended | \$0.00 | \$0.00 |
| Match Contributed | \$0.00 | \$0.00 |

Activity Description:

DESIGN AND CONSTRUCTION OF SOME BRIDGES AT SUSUA ALTA WARD, MUNICIPALITY OF YAUCO. THIS NEW CONSTRUCTION WILL BE MADE TO PREVENT SERIOUS FLOODING DAMAGE AT THE RESIDENTIAL AREA. WITHOUT THE IMPROVEMENT, THE RESIDENTIAL AREA AT SUSUA ALTA WARD WILL REMAIN UNPROTECTED. THE SUSUA ALTA COMMUNITY IS COMPOSED OF APPROXIMATELY 346 HOUSEHOLDS, ALL OF LOW-MODERATE HOUSING UNITS. ALL OF THEM WILL BE POSITIVELY AFFECTED BY THE PROPOSED PROJECT. THE BRIDGE IS EASIER AND MORE COST EFFECTIVE COMPARED TO ELEVATION OF SITE TERRAIN OR ANY OTHER INDIVIDUAL ADJUSTMENT. THIS PROJECT WILL ELIMINATE FLOODING RISK IN THE AREA.THE HOUSING UNITS LOCATED IN THE AREA WILL BE PERMANENTLY SAFE OF THE ACTUAL RISK. THE PROJECT WILL PROVIDE A SAFE ACCESS ROUTE FOR RESIDENTS AND PROMOTE THE CREATION OF SMALL BUSINESSES THAT WILL SUPPORT ECONOMIC

Location Description:

SUSUA ALTA WARD, MUNICIPALITY OF YAUCO. Proposed Beneficiaries: Proposed Total=1039 Low=632 Mod=407 Census Track/Block: 750201(2)

Activity Progress Narrative:

Municipality is in the procurement process.





| | This Report Period | Cumulative Actual Total / Expected |
|----------------------------|--------------------|------------------------------------|
| | Total | Total |
| # of Linear feet of Public | 0 | 0/277 |

Beneficiaries Performance Measures

| City | County | State | Zip | Status / Accept |
|------|---|-----------------|-----------------|-----------------|
| | | | | |
| • | | | | |
| | | | | |
| | | | | Amount |
| | | | | |
| | ^{City} Igeted - Detail ces Found | Igeted - Detail | lgeted - Detail | lgeted - Detail |



08-DR-FC-68-002 Yauco DESIGN FOR CONSTRUCTION OF BRIDGE

| Activitiy Category: | Activity Status: |
|--|-------------------------------------|
| Construction/reconstruction of streets | Under Way |
| Project Number: | Project Title: |
| 08-DR-001 | INFRASTRUCTURE |
| Projected Start Date: | Projected End Date: |
| 06/01/2010 | 06/01/2014 |
| Benefit Type: Area() | Completed Activity Actual End Date: |
| National Objective: | Responsible Organization: |
| Low/Mod | MUNICIPALITY OF YAUCO |

| Overall | Oct 1 thru Dec 31, 2010 | To Date |
|---|-------------------------|-------------|
| Total Projected Budget from All Sources | N/A | \$73,400.00 |
| Total Budget | \$0.00 | \$73,400.00 |
| Total Obligated | \$0.00 | \$78,300.00 |
| Total Funds Drawdown | \$0.00 | \$0.00 |
| Program Funds Drawdown | \$0.00 | \$0.00 |
| Program Income Drawdown | \$0.00 | \$0.00 |
| Program Income Received | \$0.00 | \$0.00 |
| Total Funds Expended | \$0.00 | \$0.00 |
| MUNICIPALITY OF YAUCO | \$0.00 | \$0.00 |
| Most Impacted and Distressed Expended | \$0.00 | \$0.00 |
| Match Contributed | \$0.00 | \$0.00 |

Activity Description:

DESIGN AND CONSTRUCTION OF ONE BRIDGE AT QUEBRADA BERRENCHIN, ALMACIGO WARD, MUNICIPALITY OF YAUCO. THIS NEW CONSTRUCTION WILL BE MADE TO PREVENT SERIOUS FLOODING DAMAGE AT THE RESIDENTIAL AREA. WITHOUT THE IMPROVEMENT, THE RESIDENTIAL AREA ATALMACIGO BAJO WARD, WILL REMAIN UNPROTECTED. THE BRIDGE IS EASIER AND MORE COST EFFECTIVE COMPARED TO THE ELEVATION OF SITE TERRAIN OR ANY OTHER INDIVIDUAL ADJUSTMENT. THIS PROJECT WILL ELIMINATE FLOODING RISK IN THE AREA.THE HOUSING UNITS LOCATED ON THAT AREA WILL BE PERMANENTLY PROTECTED. THE PROJECT WILL PROVIDE SAFE ACCESS TO THE RESIDENTS AND PROMOTE THE CREATION OF SMALL BUSINESSES THAT WILL SUPPORT ECONOMIC GROWTH IN THE AREA.

Location Description:

QUEBRADA BERRENCHIN SECTOR, ALMACIGO BAJO WARD, YAUCO. Proposed Beneficiaries: Proposed Total=187 Low=130 Mod=57 Census Track/Block: 750400(2)

Activity Progress Narrative:

Municipality is in the procurement process.



| | This Report Period | Cumulative Actual Total / Expected |
|----------------------------|--------------------|------------------------------------|
| | Total | Total |
| # of Linear feet of Public | 0 | 0/21 |

Beneficiaries Performance Measures

| Activity Locations | City | County | State | Zip | Status / Accept |
|--------------------------------|---------------|--------|-------|-----|-----------------|
| Other Funding Sources | • | | | | |
| No Other Match Funding Sources | Sources Found | | | | Amount |
| No Other Funding Sources Found | | | | | |
| Total Other Funding Sources | | | | | |



08-DR-FC-68-003 Yauco DESIGN FOR CONSTRUCTION OF BRIDGE

| Activitiy Category: | Activity Status: |
|--|-------------------------------------|
| Construction/reconstruction of streets | Under Way |
| Project Number: | Project Title: |
| 08-DR-001 | INFRASTRUCTURE |
| Projected Start Date: | Projected End Date: |
| 06/01/2010 | 06/01/2014 |
| Benefit Type: Area() | Completed Activity Actual End Date: |
| National Objective: | Responsible Organization: |
| Low/Mod | MUNICIPALITY OF YAUCO |

| Overall | Oct 1 thru Dec 31, 2010 | To Date |
|---|-------------------------|-------------|
| Total Projected Budget from All Sources | N/A | \$53,500.00 |
| Total Budget | \$0.00 | \$53,500.00 |
| Total Obligated | \$0.00 | \$55,700.00 |
| Total Funds Drawdown | \$0.00 | \$0.00 |
| Program Funds Drawdown | \$0.00 | \$0.00 |
| Program Income Drawdown | \$0.00 | \$0.00 |
| Program Income Received | \$0.00 | \$0.00 |
| Total Funds Expended | \$0.00 | \$0.00 |
| MUNICIPALITY OF YAUCO | \$0.00 | \$0.00 |
| Most Impacted and Distressed Expended | \$0.00 | \$0.00 |
| Match Contributed | \$0.00 | \$0.00 |

Activity Description:

DESIGN AND CONSTRUCTION OF BRIDGES AT SECTOR SANTA CLARA, RIO PRIETO WARD, MUNICIPALITY OF YAUCO. THIS NEW CONSTRUCTION WILL BE MADE TO PREVENT SERIOUS FLOODING DAMAGE AT NEARBY RESIDENTIAL AREAS. WITHOUT THE IMPROVEMENT, THE RESIDENTIAL AREA ATRIO PRIETO WARD WILL CONTINUE WITHOUT PROTECTION. THE RIO PRIETO COMMUNITY IS COMPOSED OF APPROXIMATELY 282 HOUSEHOLDS, ALL OF LOW-MODERATE HOUSING UNITS. ALL OF THEM WILL BE POSITIVELY AFFECTED BY THE PROPOSED PROJECT. THE BRIDGE IS EASIER AND MORE COST EFFECTIVE COMPARED TO THE ELEVATION OF SITE TERRAIN OR ANY OTHER TYPES OF INDIVIDUAL ADJUSTMENT. THIS PROJECT WILL AVOID FUTURE FLOODING RISKS IN THE AREA.THE HOUSING UNITS LOCATED IN THE AREA WILL BE PERMANENTLY PROTECTED. THE PROJECT WILL PROVIDE SAFE ACCESS TO THE RESIDENTS AND PROMOTE THE CREATION OF SMALL BUSINESSES THAT WILL SUPPORT ECONOMIC GROWTH IN THE AREA.

Location Description:

SANTA CLARA SECTOR AT RIO PRIETO WARD, MUNICIPALITY OF YAUCO. Proposed Beneficiaries: Proposed Total=847 Low=754 Mod=93 Census Block/Track: 750101(1)

Activity Progress Narrative:

Municipality is in the procurement process.



| | This Report Period | Cumulative Actual Total / Expected |
|----------------------------|--------------------|------------------------------------|
| | Total | Total |
| # of Linear feet of Public | 0 | 0/257 |

Beneficiaries Performance Measures

No Beneficiaries Performance Measures found.

| Activity | Locations |
|----------|-----------|
|----------|-----------|

| Address | City | County | State | Zip | Status / Accept |
|------------------------------------|----------|--------|-------|-----|-----------------|
| | | | | | |
| Other Funding Sources Budgeted | - Detail | | | | |
| No Other Match Funding Sources Fou | Ind | | | | |

Other Funding Sources

No Other Funding Sources Found Total Other Funding Sources

Project # / Title: 08-DR-002 / HOUSING

Grantee Activity Number:08-DR-AB-25-001 GuanicaActivity Title:REHABILITATION OF HOUSING

| Activitiy Category: | Activity Status: |
|---|-------------------------------------|
| Rehabilitation/reconstruction of residential structures | Under Way |
| Project Number: | Project Title: |
| 08-DR-002 | HOUSING |
| Projected Start Date: | Projected End Date: |
| 06/01/2010 | 06/01/2014 |
| Benefit Type: Direct(HouseHold) | Completed Activity Actual End Date: |
| National Objective: | Responsible Organization: |
| Low/Mod | MUNICIPALITY OF GUANICA |

Overall

Oct 1 thru Dec 31, 2010 To Date



| Total Projected Budget from All Sources | N/A | \$260,000.00 |
|---|--------|--------------|
| Total Budget | \$0.00 | \$260,000.00 |
| Total Obligated | \$0.00 | \$400,000.00 |
| Total Funds Drawdown | \$0.00 | \$0.00 |
| Program Funds Drawdown | \$0.00 | \$0.00 |
| Program Income Drawdown | \$0.00 | \$0.00 |
| Program Income Received | \$0.00 | \$0.00 |
| Total Funds Expended | \$0.00 | \$0.00 |
| MUNICIPALITY OF GUANICA2 | \$0.00 | \$0.00 |
| Most Impacted and Distressed Expended | \$0.00 | \$0.00 |
| Match Contributed | \$0.00 | \$0.00 |

Activity Description:

REHABILITATION OF 20 SINGLE HOUSING IN DIFFERENT WARDS OF THE MUNICIPALITY OF GUANICA AS FOLLOW; ARENA,CAÑO,CARENERO,CIENAGA,ENSENADA,PUEBLO,MONTALVA AND SUSUA. TO IMPROVED RESIDENTIAL PROPERTIES AND MAKE THEM LESS PRONE TO DAMAGE.

This activity was reduced by \$140,000 in corformity with the Substantial Amendment to include the Affordable Rental Housing category. (Feb. 2012)

Location Description:

ARENA, CAÑO, CARENERO, CIENAGA, ENSENADA, PUEBLO, MONTALVA AND SUSUA BAJA WARDS AT THE MUNICIPALITY OF GUANICA.

Activity Progress Narrative:

Municipality is in the planning and internal coordination process for the project.

Accomplishments Performance Measures

No Accomplishments Performance Measures

Beneficiaries Performance Measures

| | | This Report Period | | Cumula | Cumulative Actual Total / Expected | | |
|--------------------|-----|--------------------|-------|--------|------------------------------------|-------|---------|
| | Low | Mod | Total | Low | Mod | Total | Low/Mod |
| # of Households | 0 | 0 | 0 | 0/10 | 0/10 | 0/20 | 0 |
| # Owner Households | 0 | 0 | 0 | 0/10 | 0/10 | 0/20 | 0 |

Activity Locations

No Activity Locations found.

Other Funding Sources Budgeted - Detail

No Other Match Funding Sources Found

Other Funding Sources

No Other Funding Sources Found Total Other Funding Sources







08-DR-AB-27-001 Guayanilla REHABILITATION OF HOUSING

| Activitiy Category: | Activity Status: |
|---|-------------------------------------|
| Rehabilitation/reconstruction of residential structures | Under Way |
| Project Number: | Project Title: |
| 08-DR-002 | HOUSING |
| Projected Start Date: | Projected End Date: |
| 06/01/2010 | 06/01/2014 |
| Benefit Type: Direct(HouseHold) | Completed Activity Actual End Date: |
| National Objective: | Responsible Organization: |
| Low/Mod | MUNICIPALITY OF GUAYANILLA |

| Overall | Oct 1 thru Dec 31, 2010 | To Date |
|---|-------------------------|--------------|
| Total Projected Budget from All Sources | N/A | \$400,000.00 |
| Total Budget | \$0.00 | \$400,000.00 |
| Total Obligated | \$0.00 | \$400,000.00 |
| Total Funds Drawdown | \$0.00 | \$0.00 |
| Program Funds Drawdown | \$0.00 | \$0.00 |
| Program Income Drawdown | \$0.00 | \$0.00 |
| Program Income Received | \$0.00 | \$0.00 |
| Total Funds Expended | \$0.00 | \$0.00 |
| MUNICIPALITY OF GUAYANILLA | \$0.00 | \$0.00 |
| Most Impacted and Distressed Expended | \$0.00 | \$0.00 |
| Match Contributed | \$0.00 | \$0.00 |

Activity Description:

Between the 21 and 23 of September 2008, the municipality of Guayanilla received about 17.9 inches of rain. This event caused floods and landslides that affected several homes in the targeted wards. The proposed project will assist in the rehabilitation of 13 houses that were affected by the aforementioned events. The assistance will consist in the following: a)replacement of affected floors, walls and sealing; b) removal of structural barriers; c) replacement of affected doors and windows; d)reparation of electrical and water systems and; e) roof sealing. The municipality will request additional information to verify that the requested rehabilitations are related to a natural disaster.

Location Description:

Boca Ward; Pueblo Ward; Indios Ward; Jagua Tuna Ward; Quebradas Ward; Sierra Baja Ward.

Activity Progress Narrative:

Municipality is in the planning and internal coordination process for the project.





No Accomplishments Performance Measures

Beneficiaries Performance Measures

| | This Report Period | | | Cumulative Actual Total / Expected | | | |
|--------------------|--------------------|-----|-------|------------------------------------|------|-------|---------|
| | Low | Mod | Total | Low | Mod | Total | Low/Mod |
| # of Households | 0 | 0 | 0 | 0/10 | 0/10 | 0/20 | 0 |
| # Owner Households | 0 | 0 | 0 | 0/10 | 0/10 | 0/20 | 0 |

Activity Locations

No Activity Locations found.

Other Funding Sources Budgeted - Detail No Other Match Funding Sources Found

Other Funding Sources

No Other Funding Sources Found Total Other Funding Sources



08-DR-AB-28-005 Gurabo HOUSING REHABILITATION

Activitiy Category:

Rehabilitation/reconstruction of residential structures

Project Number: 08-DR-002

Projected Start Date: 06/01/2010

Benefit Type: Direct (HouseHold)

National Objective: Low/Mod

Activity Status: Under Way Project Title: HOUSING Projected End Date: 06/01/2014 Completed Activity Actual End Date:

Responsible Organization: MUNICIPALITY OF GURABO

| Overall | Oct 1 thru Dec 31, 2010 | To Date |
|---|-------------------------|-------------|
| Total Projected Budget from All Sources | N/A | \$60,000.00 |
| Total Budget | \$0.00 | \$60,000.00 |
| Total Obligated | \$0.00 | \$0.00 |
| Total Funds Drawdown | \$0.00 | \$0.00 |
| Program Funds Drawdown | \$0.00 | \$0.00 |
| Program Income Drawdown | \$0.00 | \$0.00 |
| Program Income Received | \$0.00 | \$0.00 |
| Total Funds Expended | \$0.00 | \$0.00 |
| MUNICIPALITY OF GURABO | \$0.00 | \$0.00 |
| Most Impacted and Distressed Expended | \$0.00 | \$0.00 |
| Match Contributed | \$0.00 | \$0.00 |

Activity Description:

HOUSING REHAB

Location Description:

GURABO MUNICIPALITY

Activity Progress Narrative:

Municipality is in the planning and internal coordination process for the project.

Accomplishments Performance Measures

| | This Report Period | Cumulative Actual Total / Expected |
|-------------------------|--------------------|------------------------------------|
| | Total | Total |
| # of Housing Units | 0 | 0/1 |
| # of Singlefamily Units | 0 | 0/1 |



Beneficiaries Performance Measures

| | This Report Period | | | Cumula | Cumulative Actual Total / Expected | | |
|--------------------|--------------------|-----|-------|--------|------------------------------------|-------|---------|
| | Low | Mod | Total | Low | Mod | Total | Low/Mod |
| # of Households | 0 | 0 | 0 | 0/0 | 0/1 | 0/1 | 0 |
| # Owner Households | 0 | 0 | 0 | 0/0 | 0/1 | 0/1 | 0 |

Activity Locations

No Activity Locations found.

Other Funding Sources Budgeted - Detail No Other Match Funding Sources Found

Other Funding Sources

No Other Funding Sources Found Total Other Funding Sources



08-DR-AB-35-002 Juncos REHABILITATION OF HOUSING

| Activitiy Category: | Activity Status: |
|---|-------------------------------------|
| Rehabilitation/reconstruction of residential structures | Under Way |
| Project Number: | Project Title: |
| 08-DR-002 | HOUSING |
| Projected Start Date: | Projected End Date: |
| 06/01/2010 | 06/01/2014 |
| Benefit Type: Direct(HouseHold) | Completed Activity Actual End Date: |
| National Objective: | Responsible Organization: |
| Low/Mod | MUNICIPALITY OF JUNCOS |

| Overall | Oct 1 thru Dec 31, 2010 | To Date |
|---|-------------------------|--------------|
| Total Projected Budget from All Sources | N/A | \$200,000.00 |
| Total Budget | \$0.00 | \$200,000.00 |
| Total Obligated | \$0.00 | \$200,000.00 |
| Total Funds Drawdown | \$0.00 | \$0.00 |
| Program Funds Drawdown | \$0.00 | \$0.00 |
| Program Income Drawdown | \$0.00 | \$0.00 |
| Program Income Received | \$0.00 | \$0.00 |
| Total Funds Expended | \$0.00 | \$0.00 |
| MUNICIPALITY OF JUNCOS | \$0.00 | \$0.00 |
| Most Impacted and Distressed Expended | \$0.00 | \$0.00 |
| Match Contributed | \$0.00 | \$0.00 |

Activity Description:

REHABILITATION OF 4 SINGLE HOUSING OCCUPIED BY OWNERS LOW AND MODERATE INCOME AT JUNCOS MUNICIPALITY TO IMPROVE RESIDENTIAL PROPERTIES AND MAKE THEM LESS PRONE TO DAMAGE.

Location Description:

LA CEIBA SECTOR, CEIBA NORTE WARD, JUNCOS

Activity Progress Narrative:

Municipality started procurement process on December 2010

Accomplishments Performance Measures

No Accomplishments Performance Measures



Beneficiaries Performance Measures

| | This Report Period | | Cumula | Cumulative Actual Total / Expected | | | |
|--------------------|--------------------|-----|--------|------------------------------------|-----|-------|---------|
| | Low | Mod | Total | Low | Mod | Total | Low/Mod |
| # of Households | 0 | 0 | 0 | 0/2 | 0/2 | 0/4 | 0 |
| # Owner Households | 0 | 0 | 0 | 0/2 | 0/2 | 0/4 | 0 |

Activity Locations

No Activity Locations found.

Other Funding Sources Budgeted - Detail No Other Match Funding Sources Found

Other Funding Sources

No Other Funding Sources Found Total Other Funding Sources



08-DR-AB-44-001 Maunabo REHABILITATION OF HOUSING

Activitiy Category:

Rehabilitation/reconstruction of residential structures

Project Number: 08-DR-002

Projected Start Date: 06/01/2010

Benefit Type: Direct (HouseHold)

National Objective: Low/Mod

Activity Status: Under Way Project Title: HOUSING Projected End Date: 06/01/2014 Completed Activity Actual End Date:

Responsible Organization: MUNICIPALITY OF MAUNABO

| Overall | Oct 1 thru Dec 31, 2010 | To Date |
|---|-------------------------|--------------|
| Total Projected Budget from All Sources | N/A | \$260,000.00 |
| Total Budget | \$0.00 | \$260,000.00 |
| Total Obligated | \$0.00 | \$400,000.00 |
| Total Funds Drawdown | \$25,200.00 | \$25,200.00 |
| Program Funds Drawdown | \$25,200.00 | \$25,200.00 |
| Program Income Drawdown | \$0.00 | \$0.00 |
| Program Income Received | \$0.00 | \$0.00 |
| Total Funds Expended | \$25,200.00 | \$25,200.00 |
| MUNICIPALITY OF MAUNABO | \$25,200.00 | \$25,200.00 |
| Most Impacted and Distressed Expended | \$0.00 | \$0.00 |
| Match Contributed | \$0.00 | \$0.00 |

Activity Description:

REHABILITATION OF 20 SINGLE HOUSING IN DIFFERENT WARDS AT THE MUNICIPALITY OF MAUNABO TO IMPROVEMENT RESIDENTIAL PROPERTIES AND MAKE THEM LESS PRONE TO DAMAGE. This activity was reduced by \$140,000 in corformity with the Substantial Amendment to include the Affordable Rental Housing category. (Feb. 2012)

Location Description:

CALZADA, EMAJAGUA, TALANTE, LIZAS, MATUYAS, MATUYAS BAJO, PUEBLO AND PALO SECO WARDS AT MUNICIPALITY OF MAUNABO.

Activity Progress Narrative:

These payments consist of preliminary work related to: design, pre-construction inspections, and related expenses.



| | This Report Period | Cumulative Actual Total / Expected |
|-------------------------|--------------------|------------------------------------|
| | Total | Total |
| # of Housing Units | 0 | 0/20 |
| # of Singlefamily Units | 0 | 0/20 |

Beneficiaries Performance Measures

| | This Report Period | | | Cumula | Cumulative Actual Total / Expected | | |
|--------------------|--------------------|-----|-------|--------|------------------------------------|-------|---------|
| | Low | Mod | Total | Low | Mod | Total | Low/Mod |
| # of Households | 0 | 0 | 0 | 0/10 | 0/10 | 0/20 | 0 |
| # Owner Households | 0 | 0 | 0 | 0/10 | 0/10 | 0/20 | 0 |

Activity Locations

No Activity Locations found.

Other Funding Sources Budgeted - Detail

No Other Match Funding Sources Found

Other Funding Sources

No Other Funding Sources Found Total Other Funding Sources



08-DR-AB-47-001 Naguabo REHABILITATION OF HOUSING

| Activitiy Category: | Activity Status: |
|---|-------------------------------------|
| Rehabilitation/reconstruction of residential structures | Under Way |
| Project Number: | Project Title: |
| 08-DR-002 | HOUSING |
| Projected Start Date: | Projected End Date: |
| 06/01/2010 | 06/01/2014 |
| Benefit Type: Direct(HouseHold) | Completed Activity Actual End Date: |
| National Objective: | Responsible Organization: |
| Low/Mod | MUNICIPALITY OF NAGUABO |

| Overall | Oct 1 thru Dec 31, 2010 | To Date |
|---|-------------------------|--------------|
| Total Projected Budget from All Sources | N/A | \$238,450.00 |
| Total Budget | \$0.00 | \$238,450.00 |
| Total Obligated | \$0.00 | \$400,000.00 |
| Total Funds Drawdown | \$0.00 | \$0.00 |
| Program Funds Drawdown | \$0.00 | \$0.00 |
| Program Income Drawdown | \$0.00 | \$0.00 |
| Program Income Received | \$0.00 | \$0.00 |
| Total Funds Expended | \$0.00 | \$0.00 |
| MUNICIPALITY OF NAGUABO | \$0.00 | \$0.00 |
| Most Impacted and Distressed Expended | \$0.00 | \$0.00 |
| Match Contributed | \$0.00 | \$0.00 |

Activity Description:

REHABILITATION OF 13 SINGLE HOUSING FOR LOW AND MODERATE FAMILIES AT THE MUNICIAPLITY OF NAGUABO TO IMPROVE RESIDENTIAL PROPERTIES AND MAKE THEM LESS PRONE TO DAMAGE. This activity was reduced by \$140,000 in corformity with the Substantial Amendment to include the Affordable Rental Housing category. (Feb. 2012)

Location Description:

MARIANA, DUQUE, MAIZALES, RIO BLANCO, PEÑA POBRE, DAGUAO, HUCARES, SANTIAGOY LIMA, PUEBLO AND RIO WARDS, AT THE MUNICIPALITY OF NAGUABO.

Activity Progress Narrative:

Construction has not started yet.

Accomplishments Performance Measures

This Report Period Total

Cumulative Actual Total / Expected Total



| # of Housing Units | 0 | 0/13 |
|-------------------------|---|------|
| # of Singlefamily Units | 0 | 0/13 |

Beneficiaries Performance Measures

| | This Report Period | | | Cumulative Actual Total / Expected | | | |
|--------------------|--------------------|-----|-------|------------------------------------|-----|-------|---------|
| | Low | Mod | Total | Low | Mod | Total | Low/Mod |
| # of Households | 0 | 0 | 0 | 0/7 | 0/6 | 0/13 | 0 |
| # Owner Households | 0 | 0 | 0 | 0/7 | 0/6 | 0/13 | 0 |

Activity Locations

No Activity Locations found.

Other Funding Sources Budgeted - Detail

No Other Match Funding Sources Found

Other Funding Sources

No Other Funding Sources Found Total Other Funding Sources



08-DR-AB-50-001 Patillas REHABILITATION OF HOUSING

Activitiy Category:

Rehabilitation/reconstruction of residential structures

Project Number: 08-DR-002

Projected Start Date: 06/01/2010

Benefit Type: Direct (HouseHold)

National Objective: Low/Mod

Activity Status: Under Way Project Title: HOUSING Projected End Date: 06/01/2014 Completed Activity Actual End Date:

Responsible Organization: Municipality of Patillas

| Overall | Oct 1 thru Dec 31, 2010 | To Date |
|---|-------------------------|--------------|
| Total Projected Budget from All Sources | N/A | \$200,000.00 |
| Total Budget | \$0.00 | \$200,000.00 |
| Total Obligated | \$0.00 | \$200,000.00 |
| Total Funds Drawdown | \$48,168.04 | \$87,088.15 |
| Program Funds Drawdown | \$48,168.04 | \$87,088.15 |
| Program Income Drawdown | \$0.00 | \$0.00 |
| Program Income Received | \$0.00 | \$0.00 |
| Total Funds Expended | \$48,168.04 | \$87,088.15 |
| Municipality of Patillas | \$48,168.04 | \$87,088.15 |
| Most Impacted and Distressed Expended | \$0.00 | \$0.00 |
| Match Contributed | \$0.00 | \$0.00 |

Activity Description:

REHABILITATION OF 20 SINGLE HOUSING UNITS AT DIFFERENT WARDS, MUNICIPALITY OF PATILLAS TO IMPROVE RESIDENTIAL PROPERTIES AND MAKE THEM LESS PRONE TO DAMAGE.

Location Description:

MUÑOS RIVERA,QUEBRADA ARRIBA,MARIN,MULAS,CACAO ALTO, CACAO BAJO, MAMEY,PUEBLO,POLLOS,BAJO,APEADERO,JACABOA,RIOS,GUARDARRAYA AND JAGUAL WARDS.

Activity Progress Narrative:

Rehabilitation in progress. Construction materials and brigage salary expense.

Accomplishments Performance Measures



| | This Report Period | | | Cumula | Cumulative Actual Total / Expected | | |
|--------------------|--------------------|-----|-------|--------|------------------------------------|-------|---------|
| | Low | Mod | Total | Low | Mod | Total | Low/Mod |
| # of Households | 0 | 0 | 0 | 0/10 | 0/10 | 0/20 | 0 |
| # Owner Households | 0 | 0 | 0 | 0/10 | 0/10 | 0/20 | 0 |

Activity Locations

No Activity Locations found.

Other Funding Sources Budgeted - Detail No Other Match Funding Sources Found

Other Funding Sources

No Other Funding Sources Found Total Other Funding Sources



Grantee Activity Number: Activity Title:

08-DR-AB-58-001 San Lorenzo CONSTRUCTION OF NEW REPLACEMENT HOUSING UNITS

Activitiy Category:

Construction of new replacement housing

Project Number:

08-DR-002

Projected Start Date: 06/01/2010

Benefit Type: Direct (HouseHold)

National Objective: Low/Mod

Activity Status: Under Way Project Title: HOUSING Projected End Date: 06/01/2014 Completed Activity Actual End Date:

Responsible Organization: MUNICIPALITY OF SAN LORENZO

| Overall | Oct 1 thru Dec 31, 2010 | To Date |
|---|-------------------------|--------------|
| Total Projected Budget from All Sources | N/A | \$400,000.00 |
| Total Budget | \$0.00 | \$400,000.00 |
| Total Obligated | \$0.00 | \$400,000.00 |
| Total Funds Drawdown | \$0.00 | \$0.00 |
| Program Funds Drawdown | \$0.00 | \$0.00 |
| Program Income Drawdown | \$0.00 | \$0.00 |
| Program Income Received | \$0.00 | \$0.00 |
| Total Funds Expended | \$0.00 | \$0.00 |
| MUNICIPALITY OF SAN LORENZO | \$0.00 | \$0.00 |
| Most Impacted and Distressed Expended | \$0.00 | \$0.00 |
| Match Contributed | \$0.00 | \$0.00 |

Activity Description:

CONSTRUCTION OF 8 NEW REPLACEMENT HOUSING TO BE OCCUPIED BY 8 LOW AND MODERATE INCOME OWNERS AT MUNICIPALITY OF SAN LORENZO.FAMILIES ARE BEING RELOCATED FROM A FREQUENTLY FLOODED AREA TO AN AREA THAT DOES NOT FLOOD. The municipality employee's carried out the demolition and cleanup of housing units.

Location Description:

PUEBLO,CERRO GORDO,QUEBRADA HONDA,QUEBRADA ARENAS, QUEMADOS, JAGUAL AND FLORIDA WARDS. MUNICIPALITY OF SAN LORENZO.

Activity Progress Narrative:

In the process of evaluating candidates.



Accomplishments Performance Measures

No Accomplishments Performance Measures

Beneficiaries Performance Measures

| | This Report Period | | | Cumulativ | Cumulative Actual Total / Expected | | |
|--------------------|--------------------|-----|-------|-----------|------------------------------------|-------|---------|
| | Low | Mod | Total | Low | Mod | Total | Low/Mod |
| # of Households | 0 | 0 | 0 | 0/4 | 0/4 | 0/8 | 0 |
| # Owner Households | 0 | 0 | 0 | 0/4 | 0/4 | 0/8 | 0 |

Activity Locations

No Activity Locations found.

Other Funding Sources Budgeted - Detail No Other Match Funding Sources Found

Other Funding Sources

No Other Funding Sources Found Total Other Funding Sources





08-DR-AB-62-001 Utuado REHABILITATION OF HOUSING

| Activitiy Category: |
|---|
| Rehabilitation/reconstruction of residential structures |
| Project Number: |
| 08-DR-002 |
| Projected Start Date: |
| 06/01/2010 |
| Benefit Type: Direct (HouseHold) |
| National Objective: |
| Low/Mod |

Activity Status: Under Way Project Title: HOUSING Projected End Date: 06/01/2014 Completed Activity Actual End Date:

Responsible Organization: MUNICIPALITY OF UTUADO

| Overall | Oct 1 thru Dec 31, 2010 | To Date |
|---|-------------------------|--------------|
| Total Projected Budget from All Sources | N/A | \$400,000.00 |
| Total Budget | \$0.00 | \$400,000.00 |
| Total Obligated | \$0.00 | \$400,000.00 |
| Total Funds Drawdown | \$27,900.00 | \$27,900.00 |
| Program Funds Drawdown | \$27,900.00 | \$27,900.00 |
| Program Income Drawdown | \$0.00 | \$0.00 |
| Program Income Received | \$0.00 | \$0.00 |
| Total Funds Expended | \$27,900.00 | \$27,900.00 |
| MUNICIPALITY OF UTUADO | \$27,900.00 | \$27,900.00 |
| Most Impacted and Distressed Expended | \$0.00 | \$0.00 |
| Match Contributed | \$0.00 | \$0.00 |

Activity Description:

REHABILITATION OF 15 SINGLE HOUSING UNITS FOR LOW AND MODERATE HOUSEHOLD AT THE MUNICIPALITY OF UTUADO TO IMPROVE RESIDENTIAL PROPERTIES AND MAKE THEM LESS PRONE TO DAMAGE. AVERAGE REHABILITATION COST ARE \$18,000.00 PER UNITS.

Location Description:

LOCAL GOVERMENT AREA; ANGELES, ARENAS, CAGUANA, CANIACO, CONSEJO, DON ALONZO, GUAONICO, LAS PALMAS, LIMON, MAMEYES, PASO PALMAS, RONCADOR, SABANA GRANDE, SALTO ABAJO, SALTO ARRIBA, SANTA ROSA, SANTA ISABEL, TETUAN, PUEBLO AND VIVI ABAJO-ARRIBA WARDS. MUNICIPALITY OF UTUADO.

Activity Progress Narrative:

Construction work began and four housing units were completed during this quarter.

Accomplishments Performance Measures



| | Thi | This Report Period | | | Cumulative Actual Total / Expected | | | |
|--------------------------------|------------|--------------------|--------|-------------|---|-------|-----------------|--|
| | Low | Mod | Total | Low | Mod | Total | Low/Mod | |
| # of Households | 3 | 1 | 4 | 3/8 | 1/7 | 4/15 | 100.00 | |
| # Owner Households | 3 | 1 | 4 | 3/8 1/7 4/- | | 4/15 | 100.00 | |
| Activity Locations | | | | | | | | |
| Address | | City | County | | State | Zip | Status / Accept | |
| Other Funding Sources | s Budgeted | - Detail | | | | | | |
| No Other Match Funding | • | | | | | | | |
| Other Funding Sources | | | | | | | Amount | |
| No Other Funding Sources Found | | | | | | | | |
| Total Other Funding Sources | | | | | | | | |
| | | | | | | | | |



08-DR-AB-68-002 Yauco New Construction/Acquisition of housing units

| Activitiy Category: | Activity Status: |
|--|-------------------------------------|
| Acquisition - buyout of residential properties | Under Way |
| Project Number: | Project Title: |
| 08-DR-002 | HOUSING |
| Projected Start Date: | Projected End Date: |
| 06/01/2010 | 06/01/2014 |
| Benefit Type: Direct(HouseHold) | Completed Activity Actual End Date: |
| National Objective: | Responsible Organization: |
| Low/Mod | MUNICIPALITY OF YAUCO |

| Overall | Oct 1 thru Dec 31, 2010 | To Date |
|---|-------------------------|--------------|
| Total Projected Budget from All Sources | N/A | \$260,000.00 |
| Total Budget | \$0.00 | \$260,000.00 |
| Total Obligated | \$0.00 | \$400,000.00 |
| Total Funds Drawdown | \$0.00 | \$0.00 |
| Program Funds Drawdown | \$0.00 | \$0.00 |
| Program Income Drawdown | \$0.00 | \$0.00 |
| Program Income Received | \$0.00 | \$0.00 |
| Total Funds Expended | \$0.00 | \$0.00 |
| MUNICIPALITY OF YAUCO | \$0.00 | \$0.00 |
| Most Impacted and Distressed Expended | \$0.00 | \$0.00 |
| Match Contributed | \$0.00 | \$0.00 |

Activity Description:

ACQUISITION/New Construction OF 6 SINGLE HOUSING UNITS TO REPLACEMENT HOUSEHOLD AFFECTED BY FLOOD AT THE MUNICIPALITY OF YAUCO.THIS FAMILIES ARE BEING RELOCATED FROM FREQUENTLY FLOODED AREA TO AN AREA THAT DOES NOT FLOOD.

This activity was reduced by \$140,000 in corformity with the Substantial Amendment to include the Affordable Rental Housing category. (Feb. 2012)

Location Description:

DIEGO HERNANDEZ AND PUEBLO WARDS, YAUCO.

Activity Progress Narrative:

Municipality is in the procurement process.



Accomplishments Performance Measures

No Accomplishments Performance Measures

Beneficiaries Performance Measures

No Beneficiaries Performance Measures found.

Activity Locations

No Activity Locations found.

Other Funding Sources Budgeted - Detail

No Other Match Funding Sources Found

Other Funding Sources

No Other Funding Sources Found Total Other Funding Sources



08-DR-FC-25-001 Guanica REHABILITATION OF HOUSING

| Activitiy Category: | Activity Status: |
|---|-------------------------------------|
| Rehabilitation/reconstruction of residential structures | Under Way |
| Project Number: | Project Title: |
| 08-DR-002 | HOUSING |
| Projected Start Date: | Projected End Date: |
| 06/01/2010 | 06/01/2014 |
| Benefit Type: Direct(HouseHold) | Completed Activity Actual End Date: |
| National Objective: | Responsible Organization: |
| Low/Mod | MUNICIPALITY OF GUANICA |

| Overall | Oct 1 thru Dec 31, 2010 | To Date |
|---|-------------------------|--------------|
| Total Projected Budget from All Sources | N/A | \$140,498.90 |
| Total Budget | \$0.00 | \$140,498.90 |
| Total Obligated | \$0.00 | \$140,498.90 |
| Total Funds Drawdown | \$0.00 | \$0.00 |
| Program Funds Drawdown | \$0.00 | \$0.00 |
| Program Income Drawdown | \$0.00 | \$0.00 |
| Program Income Received | \$0.00 | \$0.00 |
| Total Funds Expended | \$0.00 | \$0.00 |
| MUNICIPALITY OF GUANICA2 | \$0.00 | \$0.00 |
| Most Impacted and Distressed Expended | \$0.00 | \$0.00 |
| Match Contributed | \$0.00 | \$0.00 |

Activity Description:

REHABILITATION OF 5 SINGLE HOUSING UNITS AT SUSUA WARD TO IMPROVE RESIDENTIAL PROPERTIES AND MAKE THEM LESS RPONE TO DAMAGE.

Location Description:

LA JOYA COMMUNITY AT SUSUA WARD, GUANICA.

Activity Progress Narrative:

Municipality is in the planning and internal coordination process for the project.

Accomplishments Performance Measures

| | This Report Period | | | Cumula | Cumulative Actual Total / Expected | | |
|--------------------|--------------------|-----|-------|--------|---|-------|---------|
| | Low | Mod | Total | Low | Mod | Total | Low/Mod |
| # of Households | 0 | 0 | 0 | 0/3 | 0/2 | 0/5 | 0 |
| # Owner Households | 0 | 0 | 0 | 0/3 | 0/2 | 0/5 | 0 |

Activity Locations

No Activity Locations found.

Other Funding Sources Budgeted - Detail No Other Match Funding Sources Found

Other Funding Sources

No Other Funding Sources Found Total Other Funding Sources



08-DR-FC-27-001 Guayanilla REHABILITATION OF HOUSING

| Activitiy Category: | Activity Status: |
|---|-------------------------------------|
| Rehabilitation/reconstruction of residential structures | Under Way |
| Project Number: | Project Title: |
| 08-DR-002 | HOUSING |
| Projected Start Date: | Projected End Date: |
| 06/01/2010 | 06/01/2014 |
| Benefit Type: Direct(HouseHold) | Completed Activity Actual End Date: |
| National Objective: | Responsible Organization: |
| Low/Mod | MUNICIPALITY OF GUAYANILLA |

| Overall | Oct 1 thru Dec 31, 2010 | To Date |
|---|-------------------------|--------------|
| Total Projected Budget from All Sources | N/A | \$160,000.00 |
| Total Budget | \$0.00 | \$160,000.00 |
| Total Obligated | \$0.00 | \$160,000.00 |
| Total Funds Drawdown | \$0.00 | \$0.00 |
| Program Funds Drawdown | \$0.00 | \$0.00 |
| Program Income Drawdown | \$0.00 | \$0.00 |
| Program Income Received | \$0.00 | \$0.00 |
| Total Funds Expended | \$0.00 | \$0.00 |
| MUNICIPALITY OF GUAYANILLA | \$0.00 | \$0.00 |
| Most Impacted and Distressed Expended | \$0.00 | \$0.00 |
| Match Contributed | \$0.00 | \$0.00 |

Activity Description:

Between the 21 and 23 of September 2008, the municipality of Guayanilla received about 17.9 inches of rain. This event caused floods and landslides that affected several homes in the targeted wards. The proposed project will assist in the rehabilitation of 7 houses that were affected by the aforementioned events. The assistance will consist in the following: a)replacement of affected floors, walls and sealing; b) removal of structural barriers; c) replacement of affected doors and windows; d)reparation of electrical and water systems and; e) roof sealing. The municipality will request additional information to verify that the requested rehabilitations are related to a natural disaster.

Location Description:

Pueblo Ward; Magas Arriba Ward; Quebradas Ward; Consejo Ward.

Activity Progress Narrative:

Municipality is in the planning and internal coordination process for the project.



Accomplishments Performance Measures

No Accomplishments Performance Measures

Beneficiaries Performance Measures

| | This Report Period | | | Cumula | Cumulative Actual Total / Expected | | |
|--------------------|--------------------|-----|-------|--------|---|-------|---------|
| | Low | Mod | Total | Low | Mod | Total | Low/Mod |
| # of Households | 0 | 0 | 0 | 0/3 | 0/2 | 0/5 | 0 |
| # Owner Households | 0 | 0 | 0 | 0/3 | 0/2 | 0/5 | 0 |

Activity Locations

No Activity Locations found.

Other Funding Sources Budgeted - Detail No Other Match Funding Sources Found

Other Funding Sources

No Other Funding Sources Found Total Other Funding Sources



Grantee Activity Number: Activity Title:

Activitiy Category:

Rehabilitation/reconstruction of residential structures

Project Number: 08-DR-002

Projected Start Date: 06/01/2012

Benefit Type: Direct (HouseHold)

National Objective:

Low/Mod

Activity Status: Under Way Project Title: HOUSING Projected End Date: 06/01/2014 Completed Activity Actual End Date:

Responsible Organization: MUNICIPALITY OF GURABO

| Overall | Oct 1 thru Dec 31, 2010 | To Date |
|---|-------------------------|--------------|
| Total Projected Budget from All Sources | N/A | \$200,000.00 |
| Total Budget | \$0.00 | \$200,000.00 |
| Total Obligated | \$0.00 | \$0.00 |
| Total Funds Drawdown | \$0.00 | \$0.00 |
| Program Funds Drawdown | \$0.00 | \$0.00 |
| Program Income Drawdown | \$0.00 | \$0.00 |
| Program Income Received | \$0.00 | \$0.00 |
| Total Funds Expended | \$0.00 | \$0.00 |
| MUNICIPALITY OF GURABO | \$0.00 | \$0.00 |
| Most Impacted and Distressed Expended | \$0.00 | \$0.00 |
| Match Contributed | \$0.00 | \$0.00 |

Activity Description:

Housing Rehab by owners:

Rehabilitation of houses affected by flooding and landslides caused by raining event of September, 21-23, 2008. The houses to be assisted are owned and occupied by low and moderate income families.

The proposed project will rehabilitate and correct any condition that threatens the health and safety of the occupants and neighborhood of houses that were affected by a natural disaster. Additional documentation will be required to validate that the damages were caused by a natural disaster and that the solicitors meets the low and moderate income requirement. Future damages will be prevented by the adoption of a mitigation plan and actions that will benefit the homeowner's property.

Location Description:

Census Tract: 210100; Blocks: 01, 02 Census Tract: 210200; Blocks: 01, 02, 04 Census Tract: 210300; Blocks: 01, 02, 03, 04 Census Tract: 210400; Blocks: 01, 02, 04 Census Tract: 210501; Blocks: 02, 03, 04 Census Tract: 210502; Blocks: 02 Masas Ward; Quebrada Infierno Ward; Celada Ward; Hato Nuevo Ward; MameyWard; Pueblo Ward; Rincon Ward; Jaguas Ward; Jaguar Ward and Navarro Ward.



Activity Progress Narrative:

Municipality is in the planning and internal coordination process for the project.

Accomplishments Performance Measures

| | This Report Period | Cumulative Actual Total / Expected |
|--------------------|--------------------|------------------------------------|
| | Total | Total |
| # of Properties | 0 | 0/4 |
| | | |
| | This Report Period | Cumulative Actual Total / Expected |
| | Total | Total |
| | | |
| # of Housing Units | 0 | 0/4 |

Beneficiaries Performance Measures

| | | This Report Period | | | Cumulative Actual Total / Expected | | |
|--------------------|-----|--------------------|-------|-----|---|-------|---------|
| | Low | Mod | Total | Low | Mod | Total | Low/Mod |
| # of Households | 0 | 0 | 0 | 0/2 | 0/2 | 0/4 | 0 |
| # Owner Households | 0 | 0 | 0 | 0/2 | 0/2 | 0/4 | 0 |

Activity Locations

No Activity Locations found.

Other Funding Sources Budgeted - Detail

No Other Match Funding Sources Found

Other Funding Sources

No Other Funding Sources Found Total Other Funding Sources





08-DR-FC-35-002 Juncos REHABILITATION OF HOUSING

| Activitiy Category: | Activity Status: |
|---|-------------------------------------|
| Rehabilitation/reconstruction of residential structures | Under Way |
| Project Number: | Project Title: |
| 08-DR-002 | HOUSING |
| Projected Start Date: | Projected End Date: |
| 06/01/2010 | 06/01/2014 |
| Benefit Type: Direct(HouseHold) | Completed Activity Actual End Date: |
| National Objective: | Responsible Organization: |
| Low/Mod | MUNICIPALITY OF JUNCOS |

| Overall | Oct 1 thru Dec 31, 2010 | To Date |
|---|-------------------------|--------------|
| Total Projected Budget from All Sources | N/A | \$200,000.00 |
| Total Budget | \$0.00 | \$200,000.00 |
| Total Obligated | \$0.00 | \$400,000.00 |
| Total Funds Drawdown | \$0.00 | \$0.00 |
| Program Funds Drawdown | \$0.00 | \$0.00 |
| Program Income Drawdown | \$0.00 | \$0.00 |
| Program Income Received | \$0.00 | \$0.00 |
| Total Funds Expended | \$0.00 | \$0.00 |
| MUNICIPALITY OF JUNCOS | \$0.00 | \$0.00 |
| Most Impacted and Distressed Expended | \$0.00 | \$0.00 |
| Match Contributed | \$0.00 | \$0.00 |

Activity Description:

REHABILITATION OF 3 SINGLE HOUSING UNITS AT THE MUNICIPALITY OF JUNCOS TO IMPROVE RESIDENTIAL PROPERTIES AND MAKE THEM LESS PRONE TO DAMAGE.

Location Description:

SECTOR LA CEIBA, CEIBA NORTE WARD, JUNCOS

Activity Progress Narrative:

Municipality started procurement process on December 2010.

Accomplishments Performance Measures



| | This Report Period | | | Cumula | Cumulative Actual Total / Expected | | |
|--------------------|--------------------|-----|-------|--------|------------------------------------|-------|---------|
| | Low | Mod | Total | Low | Mod | Total | Low/Mod |
| # of Households | 0 | 0 | 0 | 0/2 | 0/1 | 0/3 | 0 |
| # Owner Households | 0 | 0 | 0 | 0/2 | 0/1 | 0/3 | 0 |

Activity Locations

No Activity Locations found.

Other Funding Sources Budgeted - Detail No Other Match Funding Sources Found

Other Funding Sources

No Other Funding Sources Found Total Other Funding Sources



08-DR-FC-39-001 Las Piedras REHABILITATION OF HOUSING

| Activitiy Category: | Activity Status: |
|---|-------------------------------------|
| Rehabilitation/reconstruction of residential structures | Under Way |
| Project Number: | Project Title: |
| 08-DR-002 | HOUSING |
| Projected Start Date: | Projected End Date: |
| 06/01/2010 | 06/01/2014 |
| Benefit Type: Direct(HouseHold) | Completed Activity Actual End Date: |
| National Objective: | Responsible Organization: |
| Low/Mod | MUNICIPALITY OF LAS PIEDRAS |

| Overall | Oct 1 thru Dec 31, 2010 | To Date |
|---|-------------------------|--------------|
| Total Projected Budget from All Sources | N/A | \$200,000.00 |
| Total Budget | \$0.00 | \$200,000.00 |
| Total Obligated | \$0.00 | \$200,000.00 |
| Total Funds Drawdown | \$0.00 | \$0.00 |
| Program Funds Drawdown | \$0.00 | \$0.00 |
| Program Income Drawdown | \$0.00 | \$0.00 |
| Program Income Received | \$0.00 | \$0.00 |
| Total Funds Expended | \$0.00 | \$0.00 |
| MUNICIPALITY OF LAS PIEDRAS | \$0.00 | \$0.00 |
| Most Impacted and Distressed Expended | \$0.00 | \$0.00 |
| Match Contributed | \$0.00 | \$0.00 |

Activity Description:

REHABILITATION OF 8 SINGLE HOUSING UNITS AT DIFFERENT WARDS OF THE MUNICIPALITY OF LAS PIEDRAS TO IMPROVE RESIDENTIAL PROPERTIES AND MAKE THEM LESS PRONE TO DAMAGE.

Location Description:

BOQUERON, CEIBA, COLLORES, EL RIO, PUEBLO, MONTONES, QUEBRADA ARENA AND TEJAS WARDS. LAS PIEDRAS.

Activity Progress Narrative:

Municipality is in the planning and internal coordination process for the project.

Accomplishments Performance Measures



| | This Report Period | | | Cumula | Cumulative Actual Total / Expected | | |
|--------------------|--------------------|-----|-------|--------|---|-------|---------|
| | Low | Mod | Total | Low | Mod | Total | Low/Mod |
| # of Households | 0 | 0 | 0 | 0/4 | 0/4 | 0/8 | 0 |
| # Owner Households | 0 | 0 | 0 | 0/4 | 0/4 | 0/8 | 0 |

Activity Locations

No Activity Locations found.

Other Funding Sources Budgeted - Detail No Other Match Funding Sources Found

Other Funding Sources

No Other Funding Sources Found Total Other Funding Sources



Grantee Activity Number: Activity Title:

08-DR-FC-44-001 Maunabo REHABILITATION OF HOUSING

Activitiy Category: Rehabilitation/reconstruction of residential structures Project Number: 08-DR-002 Projected Start Date: 06/01/2010 Benefit Type: Direct (HouseHold) National Objective:

Activity Status: Under Way Project Title: HOUSING Projected End Date: 06/29/2012 Completed Activity Actual End Date:

Responsible Organization: Local Goverment,municipality of Maunabo

| Overall | Oct 1 thru Dec 31, 2010 | To Date |
|---|-------------------------|--------------|
| Total Projected Budget from All Sources | N/A | \$200,000.00 |
| Total Budget | \$0.00 | \$200,000.00 |
| Total Obligated | \$0.00 | \$200,000.00 |
| Total Funds Drawdown | \$12,600.00 | \$12,600.00 |
| Program Funds Drawdown | \$12,600.00 | \$12,600.00 |
| Program Income Drawdown | \$0.00 | \$0.00 |
| Program Income Received | \$0.00 | \$0.00 |
| Total Funds Expended | \$12,600.00 | \$12,600.00 |
| MUNICIPALITY OF MAUNABO | \$12,600.00 | \$12,600.00 |
| Most Impacted and Distressed Expended | \$0.00 | \$0.00 |
| Match Contributed | \$0.00 | \$0.00 |

Activity Description:

Low/Mod

REHABILITATION OF 10 SINGLE HOUSING UNITS AT QUEBRADA ARENA WARD AT THE MUNICIPALITY OF MAUNABO TO IMPROVE RESIDENTIAL PROPERTIES AND MAKE THEM LESS PRONE TO DAMAGE.

Location Description:

QUEBRADA ARENA WARD AT MAUNABO MUNICIAPLITY

Activity Progress Narrative:

These payments consists of preliminary work related to: design, pre-construction inspections, and related expenses.

| | This Report Period | Cumulative Actual Total / Expected |
|-------------------------|--------------------|---|
| | Total | Total |
| # of Housing Units | 0 | 0/10 |
| # of Singlefamily Units | 0 | 0/10 |



| | This Report Period | | Cumulative Actual Total / Expected | | | | |
|--------------------|--------------------|-----|------------------------------------|-----|-----|-------|---------|
| | Low | Mod | Total | Low | Mod | Total | Low/Mod |
| # of Households | 0 | 0 | 0 | 0/5 | 0/5 | 0/10 | 0 |
| # Owner Households | 0 | 0 | 0 | 0/5 | 0/5 | 0/10 | 0 |

Activity Locations

No Activity Locations found.

Other Funding Sources Budgeted - Detail

No Other Match Funding Sources Found

Other Funding Sources

No Other Funding Sources Found Total Other Funding Sources



08-DR-FC-47-001 Naguabo REHABILITATION OF HOUSING

| Activitiy Category: | Activity Status: |
|---|-------------------------------------|
| Rehabilitation/reconstruction of residential structures | Under Way |
| Project Number: | Project Title: |
| 08-DR-002 | HOUSING |
| Projected Start Date: | Projected End Date: |
| 06/01/2010 | 06/01/2014 |
| Benefit Type: Direct(HouseHold) | Completed Activity Actual End Date: |
| National Objective: | Responsible Organization: |
| Low/Mod | MUNICIPALITY OF NAGUABO |

| Overall | Oct 1 thru Dec 31, 2010 | To Date |
|---|-------------------------|--------------|
| Total Projected Budget from All Sources | N/A | \$200,000.00 |
| Total Budget | \$0.00 | \$200,000.00 |
| Total Obligated | \$0.00 | \$200,000.00 |
| Total Funds Drawdown | \$0.00 | \$0.00 |
| Program Funds Drawdown | \$0.00 | \$0.00 |
| Program Income Drawdown | \$0.00 | \$0.00 |
| Program Income Received | \$0.00 | \$0.00 |
| Total Funds Expended | \$0.00 | \$0.00 |
| MUNICIPALITY OF NAGUABO | \$0.00 | \$0.00 |
| Most Impacted and Distressed Expended | \$0.00 | \$0.00 |
| Match Contributed | \$0.00 | \$0.00 |

Activity Description:

REHABILITATION OF 10 SINGLE HOUSING UNITS FOR LOW AND MODERATE INCOME FAMILIES TO IMPROVE RESIDENTIAL PROPERTIES AND MAKE THEM LESS PRONE TO DAMAGE AT THE MUNICIPALITY OF NAGUABO.

Location Description:

MARIANA, DUQUE, MAIZALES, RIO BLANCO, PEÑA POBRE, DAGUAO, HUCARES, SANTIAGO Y LIMA, PUEBLO AND RIO WARDS. NAGUABO.

Activity Progress Narrative:

The project is in progress.

| | This Report Period | Cumulative Actual Total / Expected |
|-------------------------|--------------------|---|
| | Total | Total |
| # of Housing Units | 0 | 0/10 |
| # of Singlefamily Units | 0 | 0/10 |



| | | This Report Period | | Cumula | Cumulative Actual Total / Expected | | |
|--------------------|-----|--------------------|-------|--------|------------------------------------|-------|---------|
| | Low | Mod | Total | Low | Mod | Total | Low/Mod |
| # of Households | 0 | 0 | 0 | 0/5 | 0/5 | 0/10 | 0 |
| # Owner Households | 0 | 0 | 0 | 0/5 | 0/5 | 0/10 | 0 |

Activity Locations

No Activity Locations found.

Other Funding Sources Budgeted - Detail

No Other Match Funding Sources Found

Other Funding Sources

No Other Funding Sources Found Total Other Funding Sources



| Activitiy Category: | Activity Status: |
|---|-------------------------------------|
| Construction of new replacement housing | Under Way |
| Project Number: | Project Title: |
| 08-DR-002 | HOUSING |
| Projected Start Date: | Projected End Date: |
| 06/01/2010 | 06/01/2014 |
| Benefit Type: Direct (HouseHold) | Completed Activity Actual End Date: |
| National Objective: | Responsible Organization: |
| Low/Mod | Municipality of Patillas |

| Overall | Oct 1 thru Dec 31, 2010 | To Date |
|---|-------------------------|--------------|
| Total Projected Budget from All Sources | N/A | \$200,000.00 |
| Total Budget | \$0.00 | \$200,000.00 |
| Total Obligated | \$0.00 | \$200,000.00 |
| Total Funds Drawdown | \$76,500.00 | \$76,500.00 |
| Program Funds Drawdown | \$76,500.00 | \$76,500.00 |
| Program Income Drawdown | \$0.00 | \$0.00 |
| Program Income Received | \$0.00 | \$0.00 |
| Total Funds Expended | \$76,500.00 | \$76,500.00 |
| Municipality of Patillas | \$76,500.00 | \$76,500.00 |
| Most Impacted and Distressed Expended | \$0.00 | \$0.00 |
| Match Contributed | \$0.00 | \$0.00 |

Activity Description:

CONSTRUCTION OF FIVE (5) PRE-FABRICATE HOUSING AT DIFFERENT WARDS OF THE MUNICIPALITY OF PATILLAS. THE IMPROVEMENT ARE TO BUILT PRE-FSBRICATE HUOSES IN CONCRETE FOR REPLACE THE HOMES THAT WERE DESTROYED BY DISASTER THE PASS THROUGH DURING SEPTEMBER 20TH TO THE 23TH OF 2008. FIRST AND ONLY PHASE.

Location Description:

MUNICIPALITY AREA, PATILLAS (Munoz Rivera, Quebrada Arriba, Marin, Mulas, Cacao Alto, Cacao Bajo, Mamey, Pueblo, Pollos, Bajo, Apeadero, Jacaboa, Rios, Guardarraya and Jagual Wards).

Activity Progress Narrative:

The project is in progress.

Accomplishments Performance Measures

This Report Period Total Cumulative Actual Total / Expected Total



| # of Housing Units | 0 | 0/5 |
|-------------------------|---|-----|
| # of Singlefamily Units | 0 | 0/5 |

| | This Report Period | | Cumulative Actual Total / Expected | | | | |
|--------------------|--------------------|-----|---|-----|-----|-------|---------|
| | Low | Mod | Total | Low | Mod | Total | Low/Mod |
| # of Households | 0 | 0 | 0 | 0/3 | 0/2 | 0/5 | 0 |
| # Owner Households | 0 | 0 | 0 | 0/3 | 0/2 | 0/5 | 0 |

Activity Locations

No Activity Locations found.

Other Funding Sources Budgeted - Detail

No Other Match Funding Sources Found

Other Funding Sources

No Other Funding Sources Found Total Other Funding Sources



Grantee Activity Number: Activity Title:

08-DR-FC-58-001 San Lorenzo CONSTRUCTION OF NEW REPLACEMENT HOUSING

Activitiy Category:

Construction of new replacement housing

Project Number:

08-DR-002

Projected Start Date: 06/01/2010

Benefit Type: Direct (HouseHold)

National Objective: Low/Mod

Activity Status: Under Way Project Title: HOUSING Projected End Date: 06/01/2014 Completed Activity Actual End Date:

Responsible Organization: MUNICIPALITY OF SAN LORENZO

| Overall Total Projected Budget from All Sources | Oct 1 thru Dec 31, 2010 N/A | To Date \$200,000.00 |
|---|--------------------------------|--------------------------------|
| Total Budget | \$0.00 | \$200,000.00 |
| Total Obligated | \$0.00 | \$200,000.00 |
| Total Funds Drawdown | \$66,200.00 | \$111,740.00 |
| Program Funds Drawdown | \$66,200.00 | \$111,740.00 |
| Program Income Drawdown | \$0.00 | \$0.00 |
| Program Income Received | \$0.00 | \$0.00 |
| Total Funds Expended | \$66,200.00 | \$111,740.00 |
| MUNICIPALITY OF SAN LORENZO | \$66,200.00 | \$111,740.00 |
| Most Impacted and Distressed Expended | \$0.00 | \$0.00 |
| Match Contributed | \$0.00 | \$0.00 |

Activity Description:

CONSTRUCTION OF 4 NEW REPLACEMENT HOUSING FOR LOW AND MODERATE INCOME OWNERS AT THE MUNICIPALITY OF SAN LORENZO. THE FAMILIES ARE BEING RELOCATED FROM A FREQUENTLY FLOODED AREA TO AN AREA THAT DOES NOT FLOOD. The municipality employee's carried out the demolition and cleanup of housing units.

Location Description:

HATO AND PUEBLO WARDS. SAN LORENZO.

Activity Progress Narrative:

Municipality began construction of 4 houses to replace a homes for four families.

Accomplishments Performance Measures



| | This Report Period | | Cumulative Actual Total / Expected | | | | |
|--------------------|--------------------|-----|------------------------------------|-----|-----|-------|---------|
| | Low | Mod | Total | Low | Mod | Total | Low/Mod |
| # of Households | 0 | 0 | 0 | 0/2 | 0/2 | 0/4 | 0 |
| # Owner Households | 0 | 0 | 0 | 0/2 | 0/2 | 0/4 | 0 |

Activity Locations

No Activity Locations found.

Other Funding Sources Budgeted - Detail

No Other Match Funding Sources Found

Other Funding Sources

No Other Funding Sources Found Total Other Funding Sources



08-DR-FC-67-001 Yabucoa REHABILITATION OF HOUSING

| Activitiy Category: | Activity Status: |
|---|-------------------------------------|
| Rehabilitation/reconstruction of residential structures | Under Way |
| Project Number: | Project Title: |
| 08-DR-002 | HOUSING |
| Projected Start Date: | Projected End Date: |
| 06/01/2010 | 06/01/2014 |
| Benefit Type: Direct(HouseHold) | Completed Activity Actual End Date: |
| National Objective: | Responsible Organization: |
| Low/Mod | MUNICIPALITY OF YABUCOA |

| Overall | Oct 1 thru Dec 31, 2010 | To Date |
|---|-------------------------|--------------|
| Total Projected Budget from All Sources | N/A | \$200,000.00 |
| Total Budget | \$0.00 | \$200,000.00 |
| Total Obligated | \$0.00 | \$200,000.00 |
| Total Funds Drawdown | \$0.00 | \$0.00 |
| Program Funds Drawdown | \$0.00 | \$0.00 |
| Program Income Drawdown | \$0.00 | \$0.00 |
| Program Income Received | \$0.00 | \$0.00 |
| Total Funds Expended | \$0.00 | \$0.00 |
| MUNICIPALITY OF YABUCOA | \$0.00 | \$0.00 |
| Most Impacted and Distressed Expended | \$0.00 | \$0.00 |
| Match Contributed | \$0.00 | \$0.00 |

Activity Description:

REHABILITATION OF 9 SINGLE HOUSING UNITS FOR LOW AND MODERATE INCOME HOSEHOLD TO IMPROVE RESIDENTIAL PROPERTIES AND MAKE THEM LESS PRONE TO DAMAGE. AT THE MUNICIPALITY OF YABUCOA.

Location Description:

AGUACATE, CALABAZAS, CAMINO NUEVO, GUAYABOTA, JACANA, JUAN MARTIN, LIMONES, PLAYA, TEJAS AND YABUCOA-PUEBLO. MUNICIPALITY OF YABUCOA.

Activity Progress Narrative:

Municipality is in the planning and internal coordination process for the project.

| | This Report Period | Cumulative Actual Total / Expected |
|-------------------------|--------------------|------------------------------------|
| | Total | Total |
| # of Housing Units | 0 | 0/9 |
| # of Singlefamily Units | 0 | 0/9 |



| | т | This Report Period | | Cumula | Cumulative Actual Total / Expected | | |
|--------------------|-----|--------------------|-------|--------|------------------------------------|-------|---------|
| | Low | Mod | Total | Low | Mod | Total | Low/Mod |
| # of Households | 0 | 0 | 0 | 0/6 | 0/3 | 0/9 | 0 |
| # Owner Households | 0 | 0 | 0 | 0/6 | 0/3 | 0/9 | 0 |

Activity Locations

No Activity Locations found.

Other Funding Sources Budgeted - Detail

No Other Match Funding Sources Found

Other Funding Sources

No Other Funding Sources Found Total Other Funding Sources



Grantee Activity Number: Activity Title:

08-FC-DR-68-005 Yauco Acquisition and rehabilitation

| Activitiy Category: | Activity Status: |
|--|-------------------------------------|
| Acquisition - buyout of residential properties | Under Way |
| Project Number: | Project Title: |
| 08-DR-002 | HOUSING |
| Projected Start Date: | Projected End Date: |
| 11/17/2011 | 06/01/2014 |
| Benefit Type: () | Completed Activity Actual End Date: |
| National Objective: | Responsible Organization: |
| Low/Mod | MUNICIPALITY OF YAUCO |

| Overall | Oct 1 thru Dec 31, 2010 | To Date |
|---|-------------------------|--------------|
| Total Projected Budget from All Sources | N/A | \$317,098.15 |
| Total Budget | \$0.00 | \$317,098.15 |
| Total Obligated | \$0.00 | \$0.00 |
| Total Funds Drawdown | \$0.00 | \$0.00 |
| Program Funds Drawdown | \$0.00 | \$0.00 |
| Program Income Drawdown | \$0.00 | \$0.00 |
| Program Income Received | \$0.00 | \$0.00 |
| Total Funds Expended | \$0.00 | \$0.00 |
| MUNICIPALITY OF YAUCO | \$0.00 | \$0.00 |
| Most Impacted and Distressed Expended | \$0.00 | \$0.00 |
| Match Contributed | \$0.00 | \$0.00 |

Activity Description:

Acquisition of 4 units for housing to replace the house of four families afected by storm.

Location Description:

Astillas Sector Diego Hernandez ward; Nueva Vida Sector Susua Baja and Pueblo ward.

Activity Progress Narrative:

Municipality is in the procurement process.

| | This Report Period | Cumulative Actual Total / Expected |
|-----------------|--------------------|------------------------------------|
| | Total | Total |
| # of Properties | 0 | 0/4 |



| | This Report Period | Cumulative Actual Total / Expected |
|-------------------------|--------------------|------------------------------------|
| | Total | Total |
| # of Housing Units | 0 | 0/4 |
| # of Singlefamily Units | 0 | 0/4 |

No Beneficiaries Performance Measures found.

| Activity Locations | | | | | |
|--|------|--------|-------|-----|-----------------|
| Address | City | County | State | Zip | Status / Accept |
| Other Funding Sources Budger No Other Match Funding Sources | | | | | |
| Other Funding Sources | | | | | Amount |
| No Other Funding Sources Found | | | | | |
| Total Other Funding Sources | | | | | |

Project # / Title: 08-DR-003 / STATE ADMINISTRATION

| Grantee Activity Number: | 08-DR-State-ADM |
|--------------------------|---|
| Activity Title: | STATE ADMINISTRATION |
| | |
| Activitiy Category: | Activity Status: |
| Administration | Under Way |
| Project Number: | Project Title: |
| 08-DR-003 | STATE ADMINISTRATION |
| Projected Start Date: | Projected End Date: |
| 09/17/2009 | 06/01/2014 |
| Benefit Type: | Completed Activity Actual End Date: |
| () | |
| National Objective: | Responsible Organization: |
| N/A | OFFICE OF COMMISSIONER OF MUNICIPAL AFFAIRS |
| | |

| Overall Total Projected Budget from All Sources | Oct 1 thru Dec 31, 2010 N/A | To Date \$449,572.26 |
|--|---------------------------------------|--------------------------------|
| Total Budget | \$0.00 | \$449,572.26 |
| Total Obligated | \$0.00 | \$449,608.06 |



| Total Funds Drawdown | \$45,270.22 | \$115,285.86 |
|---|-------------|--------------|
| Program Funds Drawdown | \$45,270.22 | \$115,285.86 |
| Program Income Drawdown | \$0.00 | \$0.00 |
| Program Income Received | \$0.00 | \$0.00 |
| Total Funds Expended | \$45,270.22 | \$115,285.86 |
| OFFICE OF COMMISSIONER OF MUNICIPAL AFFAIRS | \$45,270.22 | \$115,285.86 |
| Most Impacted and Distressed Expended | \$0.00 | \$0.00 |
| Match Contributed | \$0.00 | \$0.00 |

Activity Description:

STATE OVERALL ADMINISTRATION

Location Description:

MCS PLAZA BUILDING, PONCE DE LEON AVENEW

Activity Progress Narrative:

Salary expenses; profesional services.

Accomplishments Performance Measures

No Accomplishments Performance Measures

Beneficiaries Performance Measures

No Beneficiaries Performance Measures found.

Activity Locations

No Activity Locations found.

Other Funding Sources Budgeted - Detail

No Other Match Funding Sources Found

Other Funding Sources No Other Funding Sources Found Total Other Funding Sources Amount

Project # / Title: 08-DR-004 / ADMINISTRATION-MUNICIPALITIES

| Grantee Activity Number: | 08-DR-AB-01-LocalGovAdm Adjuntas |
|--------------------------|----------------------------------|
| Activity Title: | OVER ALL LOCALGOV ADMINISTRATION |



| Activitiy Category: | Activity Status: |
|-----------------------|-------------------------------------|
| Administration | Under Way |
| Project Number: | Project Title: |
| 08-DR-004 | ADMINISTRATION-MUNICIPALITIES |
| Projected Start Date: | Projected End Date: |
| 06/01/2010 | 06/01/2014 |
| Benefit Type: () | Completed Activity Actual End Date: |
| National Objective: | Responsible Organization: |
| N/A | MUNICIPALITY OF ADJUNTAS |

| Overall | Oct 1 thru Dec 31, 2010 | To Date |
|---|-------------------------|-------------|
| Total Projected Budget from All Sources | N/A | \$17,291.24 |
| Total Budget | \$0.00 | \$17,291.24 |
| Total Obligated | \$0.00 | \$17,291.24 |
| Total Funds Drawdown | \$0.00 | \$0.00 |
| Program Funds Drawdown | \$0.00 | \$0.00 |
| Program Income Drawdown | \$0.00 | \$0.00 |
| Program Income Received | \$0.00 | \$0.00 |
| Total Funds Expended | \$0.00 | \$0.00 |
| MUNICIPALITY OF ADJUNTAS | \$0.00 | \$0.00 |
| Most Impacted and Distressed Expended | \$0.00 | \$0.00 |
| Match Contributed | \$0.00 | \$0.00 |

Activity Description:

LOCAL GOVERMENT, FEDERAL PROGRAMS ADMINISTRATION COST.

Location Description:

OFFICE OF FEDERAL PROGRAMS MUNICIPALITY OF ADJUNTAS

Activity Progress Narrative:

No administrative expenses for this quarter.

Accomplishments Performance Measures



No Beneficiaries Performance Measures found.

| Activity Locations | City | County | State | Zip | Status / Accept |
|--|------|--------|-------|-----|-----------------|
| Other Funding Sources Budgeted - Detail No Other Match Funding Sources Found | | | | | |
| Other Funding Sources No Other Funding Sources Found Total Other Funding Sources | | | | | Amount |



08-DR-AB-07-LocalGovAdm Arroyo Local Goverment Federal Program Adm

| Activitiy Category: | Activity Status: |
|-----------------------|-------------------------------------|
| Administration | Under Way |
| Project Number: | Project Title: |
| 08-DR-004 | ADMINISTRATION-MUNICIPALITIES |
| Projected Start Date: | Projected End Date: |
| 06/01/2010 | 06/01/2014 |
| Benefit Type: () | Completed Activity Actual End Date: |
| National Objective: | Responsible Organization: |
| N/A | MUNICIPALITY OF ARROYO |

| Overall | Oct 1 thru Dec 31, 2010 | To Date |
|---|-------------------------|-------------|
| Total Projected Budget from All Sources | N/A | \$17,291.24 |
| Total Budget | \$0.00 | \$17,291.24 |
| Total Obligated | \$0.00 | \$17,291.24 |
| Total Funds Drawdown | \$7,885.94 | \$7,885.94 |
| Program Funds Drawdown | \$7,885.94 | \$7,885.94 |
| Program Income Drawdown | \$0.00 | \$0.00 |
| Program Income Received | \$0.00 | \$0.00 |
| Total Funds Expended | \$7,885.94 | \$7,885.94 |
| MUNICIPALITY OF ARROYO | \$7,885.94 | \$7,885.94 |
| Most Impacted and Distressed Expended | \$0.00 | \$0.00 |
| Match Contributed | \$0.00 | \$0.00 |

Activity Description:

LOCAL GOVERMENT FEDERAL PROGRAM ADMINISTRATION. MUNICIPALITY OF ARROYO.

Location Description:

OFFICE OF FEDERAL PROGRAMS MUNICIPALITY OF ARROYO.

Activity Progress Narrative:

To pay payroll expenses.

Accomplishments Performance Measures



No Beneficiaries Performance Measures found.

Activity Locations

No Activity Locations found.

Other Funding Sources Budgeted - Detail

No Other Match Funding Sources Found

Other Funding Sources No Other Funding Sources Found Total Other Funding Sources



08-DR-AB-25-LocalGovAdm Guanica Local Goverment federal Program administration

| Activitiy Category: | Activity Status: |
|-----------------------|-------------------------------------|
| Administration | Under Way |
| Project Number: | Project Title: |
| 08-DR-004 | ADMINISTRATION-MUNICIPALITIES |
| Projected Start Date: | Projected End Date: |
| 06/01/2010 | 06/01/2014 |
| Benefit Type: () | Completed Activity Actual End Date: |
| National Objective: | Responsible Organization: |
| N/A | MUNICIPALITY OF GUANICA |

| Overall | Oct 1 thru Dec 31, 2010 | To Date |
|---|-------------------------|-------------|
| Total Projected Budget from All Sources | N/A | \$17,291.24 |
| Total Budget | \$0.00 | \$17,291.24 |
| Total Obligated | \$0.00 | \$17,291.24 |
| Total Funds Drawdown | \$0.00 | \$4,000.00 |
| Program Funds Drawdown | \$0.00 | \$4,000.00 |
| Program Income Drawdown | \$0.00 | \$0.00 |
| Program Income Received | \$0.00 | \$0.00 |
| Total Funds Expended | \$4,000.00 | \$8,000.00 |
| MUNICIPALITY OF GUANICA2 | \$4,000.00 | \$8,000.00 |
| Most Impacted and Distressed Expended | \$0.00 | \$0.00 |
| Match Contributed | \$0.00 | \$0.00 |

Activity Description:

LOCAL GOVERMENT FEDERAL PROGRAM ADMINISTRATION COST.

Location Description:

FEDERAL PROGRAM AT THE MUNICIPALITY OF GUANICA.

Activity Progress Narrative:

Aquisition of professional services related to the proposal submitted to OCAM.

Accomplishments Performance Measures





| Activity Locations | City | County | State | Zip | Status / Accept |
|--|------|--------|-------|-----|-----------------|
| Other Funding Sources Budgeted - No Other Match Funding Sources Fou | | | | | |
| Other Funding Sources No Other Funding Sources Found Total Other Funding Sources | | | | | Amount |





08-DR-AB-27-LocalGovAdm Guayanilla Local Goverment Federal Program Administration

| Activitiy Category: | Activity Status: |
|-----------------------|-------------------------------------|
| Administration | Under Way |
| Project Number: | Project Title: |
| 08-DR-004 | ADMINISTRATION-MUNICIPALITIES |
| Projected Start Date: | Projected End Date: |
| 06/01/2010 | 06/01/2014 |
| Benefit Type: () | Completed Activity Actual End Date: |
| National Objective: | Responsible Organization: |
| N/A | MUNICIPALITY OF GUAYANILLA |

| Overall | Oct 1 thru Dec 31, 2010 | To Date |
|---|-------------------------|-------------|
| Total Projected Budget from All Sources | N/A | \$17,291.24 |
| Total Budget | \$0.00 | \$17,291.24 |
| Total Obligated | \$0.00 | \$0.00 |
| Total Funds Drawdown | \$0.00 | \$0.00 |
| Program Funds Drawdown | \$0.00 | \$0.00 |
| Program Income Drawdown | \$0.00 | \$0.00 |
| Program Income Received | \$0.00 | \$0.00 |
| Total Funds Expended | \$0.00 | \$0.00 |
| MUNICIPALITY OF GUAYANILLA | \$0.00 | \$0.00 |
| Most Impacted and Distressed Expended | \$0.00 | \$0.00 |
| Match Contributed | \$0.00 | \$0.00 |

Activity Description:

LOCAL GOVERMENT FEDERAL PROGRAM ADMINISTRATION COST.

Location Description:

LOCAL GOVERMENT FEDERAL PROGRAM AT MUNICIPALITY OF GUAYANILLA.

Activity Progress Narrative:

No administrative expenses for this quarter.

Accomplishments Performance Measures



| Activity Locations | City | County | State | Zip | Status / Accept |
|--|------|--------|-------|-----|-----------------|
| Other Funding Sources Budgeted - No Other Match Funding Sources Fou | | | | | |
| Other Funding Sources No Other Funding Sources Found Total Other Funding Sources | | | | | Amount |



08-DR-AB-28-LocalGovAdm Gurabo Local Goverment Federal Program

| Activitiy Category: | Activity Status: |
|---|--|
| Administration | Under Way |
| Project Number: | Project Title: |
| 08-DR-004 | ADMINISTRATION-MUNICIPALITIES |
| Projected Start Date: | Projected End Date: |
| 06/01/2010 | 06/01/2014 |
| Benefit Type: () | Completed Activity Actual End Date: |
| National Objective: | Responsible Organization: |
| N/A | MUNICIPALITY OF GURABO |
| 06/01/2010 Benefit Type: () National Objective: | 06/01/2014 Completed Activity Actual End Date: Responsible Organization: |

| Overall | Oct 1 thru Dec 31, 2010 | To Date |
|---|-------------------------|-------------|
| Total Projected Budget from All Sources | N/A | \$17,291.24 |
| Total Budget | \$0.00 | \$17,291.24 |
| Total Obligated | \$0.00 | \$17,291.24 |
| Total Funds Drawdown | \$0.00 | \$0.00 |
| Program Funds Drawdown | \$0.00 | \$0.00 |
| Program Income Drawdown | \$0.00 | \$0.00 |
| Program Income Received | \$0.00 | \$0.00 |
| Total Funds Expended | \$0.00 | \$0.00 |
| MUNICIPALITY OF GURABO | \$0.00 | \$0.00 |
| Most Impacted and Distressed Expended | \$0.00 | \$0.00 |
| Match Contributed | \$0.00 | \$0.00 |

Activity Description:

LOCAL GOVERMENT FEDERAL PROGRAM ADMINISTRATION COST.

Location Description:

LOCAL GOVERMENT FEDERAL PROGRAM

Activity Progress Narrative:

No administrative expenses for this quarter.

Accomplishments Performance Measures



| Activity Locations | City | County | State | Zip | Status / Accept |
|--|------|--------|-------|-----|-----------------|
| Other Funding Sources Budgeted - No Other Match Funding Sources Fou | | | | | |
| Other Funding Sources No Other Funding Sources Found Total Other Funding Sources | | | | | Amount |





08-DR-AB-35-LocalGovAdm Juncos Local Goverment Federal Program

| Activity Status: |
|-------------------------------------|
| Under Way |
| Project Title: |
| ADMINISTRATION-MUNICIPALITIES |
| Projected End Date: |
| 06/01/2014 |
| Completed Activity Actual End Date: |
| Responsible Organization: |
| MUNICIPALITY OF JUNCOS |
| |

| Overall | Oct 1 thru Dec 31, 2010 | To Date |
|---|-------------------------|-------------|
| Total Projected Budget from All Sources | N/A | \$17,291.24 |
| Total Budget | \$0.00 | \$17,291.24 |
| Total Obligated | \$0.00 | \$17,291.24 |
| Total Funds Drawdown | \$0.00 | \$0.00 |
| Program Funds Drawdown | \$0.00 | \$0.00 |
| Program Income Drawdown | \$0.00 | \$0.00 |
| Program Income Received | \$0.00 | \$0.00 |
| Total Funds Expended | \$0.00 | \$0.00 |
| MUNICIPALITY OF JUNCOS | \$0.00 | \$0.00 |
| Most Impacted and Distressed Expended | \$0.00 | \$0.00 |
| Match Contributed | \$0.00 | \$0.00 |

Activity Description:

LOCAL GOVERMENT FEDERAL PROGRAM ADMINISTRATION COST.

Location Description:

LOCAL GOVERMENT FEDERAL PROGRAM

Activity Progress Narrative:

No administrative expenses for this quarter.

Accomplishments Performance Measures



| Activity Locations | City | County | State | Zip | Status / Accept |
|--|------|--------|-------|-----|-----------------|
| Other Funding Sources Budgeted - No Other Match Funding Sources Fou | | | | | |
| Other Funding Sources No Other Funding Sources Found Total Other Funding Sources | | | | | Amount |



08-DR-AB-36-LocalGovAdm Lajas Local Goverment Federal Porgram

| Activitiy Category: | Activity Status: |
|-----------------------|-------------------------------------|
| Administration | Under Way |
| Project Number: | Project Title: |
| 08-DR-004 | ADMINISTRATION-MUNICIPALITIES |
| Projected Start Date: | Projected End Date: |
| 06/01/2010 | 06/01/2014 |
| Benefit Type: () | Completed Activity Actual End Date: |
| National Objective: | Responsible Organization: |
| N/A | MUNICIPALITY OF LAJAS |

| Overall | Oct 1 thru Dec 31, 2010 | To Date |
|---|-------------------------|-------------|
| Total Projected Budget from All Sources | N/A | \$17,291.24 |
| Total Budget | \$0.00 | \$17,291.24 |
| Total Obligated | \$0.00 | \$17,291.24 |
| Total Funds Drawdown | \$0.00 | \$0.00 |
| Program Funds Drawdown | \$0.00 | \$0.00 |
| Program Income Drawdown | \$0.00 | \$0.00 |
| Program Income Received | \$0.00 | \$0.00 |
| Total Funds Expended | \$0.00 | \$0.00 |
| MUNICIPALITY OF LAJAS2 | \$0.00 | \$0.00 |
| Most Impacted and Distressed Expended | \$0.00 | \$0.00 |
| Match Contributed | \$0.00 | \$0.00 |

Activity Description:

LOCAL GOVERMENT FEDERAL PROGRAM ADMINISTRATION COST.

Location Description:

LOCAL GOVERMENT FEDERAL PROGRAM

Activity Progress Narrative:

No administrative expenses for this quarter.

Accomplishments Performance Measures



| Activity Locations | City | County | State | Zip | Status / Accept |
|--|------|--------|-------|-----|-----------------|
| Other Funding Sources Budgeted - Detail No Other Match Funding Sources Found | | | | | |
| Other Funding Sources No Other Funding Sources Found Total Other Funding Sources | | | | | Amount |



08-DR-AB-39-LocalGovAdm Las Piedras Local Goverment Federal Program

| Activity Status: |
|-------------------------------------|
| Under Way |
| Project Title: |
| ADMINISTRATION-MUNICIPALITIES |
| Projected End Date: |
| 06/01/2014 |
| Completed Activity Actual End Date: |
| Responsible Organization: |
| MUNICIPALITY OF LAS PIEDRAS |
| |

| Overall | Oct 1 thru Dec 31, 2010 | To Date |
|---|-------------------------|-------------|
| Total Projected Budget from All Sources | N/A | \$17,291.24 |
| Total Budget | \$0.00 | \$17,291.24 |
| Total Obligated | \$0.00 | \$17,291.24 |
| Total Funds Drawdown | \$7,666.82 | \$8,235.82 |
| Program Funds Drawdown | \$7,666.82 | \$8,235.82 |
| Program Income Drawdown | \$0.00 | \$0.00 |
| Program Income Received | \$0.00 | \$0.00 |
| Total Funds Expended | \$7,666.82 | \$8,235.82 |
| MUNICIPALITY OF LAS PIEDRAS | \$7,666.82 | \$8,235.82 |
| Most Impacted and Distressed Expended | \$0.00 | \$0.00 |
| Match Contributed | \$0.00 | \$0.00 |

Activity Description:

LOCAL GOVERMENT FEDERAL PROGRAM ADMINISTRATION COST.

Location Description:

LOCAL GOVERMENT FEDERAL PROGRAM

Activity Progress Narrative:

Profesional services, adquisition of a computer, fax machine and office equipment.

Accomplishments Performance Measures



No Beneficiaries Performance Measures found.

Activity Locations

No Activity Locations found.

Other Funding Sources Budgeted - Detail

No Other Match Funding Sources Found

Other Funding Sources No Other Funding Sources Found Total Other Funding Sources Amount



08-DR-AB-44-LocalGovAdm Maunabo Local Goverment Federal Program

| Activity Status: |
|-------------------------------------|
| Under Way |
| Project Title: |
| ADMINISTRATION-MUNICIPALITIES |
| Projected End Date: |
| 06/01/2014 |
| Completed Activity Actual End Date: |
| Responsible Organization: |
| MUNICIPALITY OF MAUNABO |
| |

| Overall | Oct 1 thru Dec 31, 2010 | To Date |
|---|-------------------------|-------------|
| Total Projected Budget from All Sources | N/A | \$17,291.24 |
| Total Budget | \$0.00 | \$17,291.24 |
| Total Obligated | \$0.00 | \$17,291.24 |
| Total Funds Drawdown | \$0.00 | \$4,000.00 |
| Program Funds Drawdown | \$0.00 | \$4,000.00 |
| Program Income Drawdown | \$0.00 | \$0.00 |
| Program Income Received | \$0.00 | \$0.00 |
| Total Funds Expended | \$0.00 | \$4,000.00 |
| MUNICIPALITY OF MAUNABO | \$0.00 | \$4,000.00 |
| Most Impacted and Distressed Expended | \$0.00 | \$0.00 |
| Match Contributed | \$0.00 | \$0.00 |

Activity Description:

LOCAL GOVERMENT FEDERAL PROGRAM ADMINISTRATION COST.

Location Description:

LOCAL GOVERMENT FEDERAL PROGRAM

Activity Progress Narrative:

No administrative expenses for this quarter.

Accomplishments Performance Measures





| Activity Locations | City | County | State | Zip | Status / Accept |
|--|------|--------|-------|-----|-----------------|
| Other Funding Sources Budgeted - Detail No Other Match Funding Sources Found | | | | | |
| Other Funding Sources No Other Funding Sources Found Total Other Funding Sources | | | | | Amount |



08-DR-AB-47-LocalGovAdm Naguabo Local Goverment Federal Program

| Activitiy Category: | Activity Status: |
|-----------------------|-------------------------------------|
| Administration | Under Way |
| Project Number: | Project Title: |
| 08-DR-004 | ADMINISTRATION-MUNICIPALITIES |
| Projected Start Date: | Projected End Date: |
| 06/01/2010 | 06/01/2014 |
| Benefit Type: () | Completed Activity Actual End Date: |
| National Objective: | Responsible Organization: |
| N/A | MUNICIPALITY OF NAGUABO |

| Overall | Oct 1 thru Dec 31, 2010 | To Date |
|---|-------------------------|-------------|
| Total Projected Budget from All Sources | N/A | \$17,291.24 |
| Total Budget | \$0.00 | \$17,291.24 |
| Total Obligated | \$0.00 | \$17,291.24 |
| Total Funds Drawdown | \$0.00 | \$3,000.00 |
| Program Funds Drawdown | \$0.00 | \$3,000.00 |
| Program Income Drawdown | \$0.00 | \$0.00 |
| Program Income Received | \$0.00 | \$0.00 |
| Total Funds Expended | \$0.00 | \$3,000.00 |
| MUNICIPALITY OF NAGUABO | \$0.00 | \$3,000.00 |
| Most Impacted and Distressed Expended | \$0.00 | \$0.00 |
| Match Contributed | \$0.00 | \$0.00 |

Activity Description:

LOCAL GOVERMENT FEDERAL PROGRAM ADMINISTRATION COST.

Location Description:

LOCAL GOVERMENT FEDERAL PROGRAM

Activity Progress Narrative:

No administrative expenses for this quarter.

Accomplishments Performance Measures



| Activity Locations | City | County | State | Zip | Status / Accept |
|--|------|--------|-------|-----|-----------------|
| Other Funding Sources Budgeted - Detail No Other Match Funding Sources Found | | | | | |
| Other Funding Sources No Other Funding Sources Found Total Other Funding Sources | | | | | Amount |





08-DR-AB-50-LocalGovAdm Patillas Over all Local Gov.Administration

| Activitiy Category: | Activity Status: |
|-----------------------|-------------------------------------|
| Administration | Under Way |
| Project Number: | Project Title: |
| 08-DR-004 | ADMINISTRATION-MUNICIPALITIES |
| Projected Start Date: | Projected End Date: |
| 06/01/2010 | 06/01/2014 |
| Benefit Type: () | Completed Activity Actual End Date: |
| National Objective: | Responsible Organization: |
| N/A | Municipality of Patillas |

| Overall | Oct 1 thru Dec 31, 2010 | To Date |
|---|-------------------------|-------------|
| Total Projected Budget from All Sources | N/A | \$17,291.24 |
| Total Budget | \$0.00 | \$17,291.24 |
| Total Obligated | \$0.00 | \$17,291.24 |
| Total Funds Drawdown | \$0.00 | \$0.00 |
| Program Funds Drawdown | \$0.00 | \$0.00 |
| Program Income Drawdown | \$0.00 | \$0.00 |
| Program Income Received | \$0.00 | \$0.00 |
| Total Funds Expended | \$0.00 | \$0.00 |
| Municipality of Patillas | \$0.00 | \$0.00 |
| Most Impacted and Distressed Expended | \$0.00 | \$0.00 |
| Match Contributed | \$0.00 | \$0.00 |

Activity Description:

OVER ALL LOCAL GOVERMENT ADMINISTRATION

Location Description:

MUNICIPALITY AREA

Activity Progress Narrative:

No administrative expenses for this quarter.

Accomplishments Performance Measures





| Activity Locations | City | County | State | Zip | Status / Accept |
|--|------|--------|-------|-----|-----------------|
| Other Funding Sources Budgeted - Detail No Other Match Funding Sources Found | | | | | |
| Other Funding Sources No Other Funding Sources Found Total Other Funding Sources | | | | | Amount |



08-DR-AB-55-LocalGovAdm Sabana Grande LOCALGOV ADM COST

| Activitiy Category: | Activity Status: |
|-----------------------|-------------------------------------|
| Administration | Under Way |
| Project Number: | Project Title: |
| 08-DR-004 | ADMINISTRATION-MUNICIPALITIES |
| Projected Start Date: | Projected End Date: |
| 07/15/2010 | 06/01/2014 |
| Benefit Type: () | Completed Activity Actual End Date: |
| National Objective: | Responsible Organization: |
| N/A | SABANA GRANDE |

| Overall | Oct 1 thru Dec 31, 2010 | To Date |
|---|-------------------------|-------------|
| Total Projected Budget from All Sources | N/A | \$17,291.24 |
| Total Budget | \$0.00 | \$17,291.24 |
| Total Obligated | \$0.00 | \$17,291.24 |
| Total Funds Drawdown | \$0.00 | \$0.00 |
| Program Funds Drawdown | \$0.00 | \$0.00 |
| Program Income Drawdown | \$0.00 | \$0.00 |
| Program Income Received | \$0.00 | \$0.00 |
| Total Funds Expended | \$0.00 | \$0.00 |
| MUNICIPALITY OF SABANA GRANDE | \$0.00 | \$0.00 |
| Most Impacted and Distressed Expended | \$0.00 | \$0.00 |
| Match Contributed | \$0.00 | \$0.00 |

Activity Description:

LOCAL GOVERMENT ADMINISTRATION COST

Location Description:

MUNICIPALITY AREA

Activity Progress Narrative:

No administrative expenses this quarter.

Accomplishments Performance Measures



| Activity Locations | City | County | State | Zip | Status / Accept |
|--|------|--------|-------|-----|-----------------|
| Other Funding Sources Budgeted - Detail No Other Match Funding Sources Found | | | | | |
| Other Funding Sources No Other Funding Sources Found Total Other Funding Sources | | | | | Amount |





08-DR-AB-58-LocalGovAdm San Lorenzo OVER ALL LOCALGOV ADMINISTRATION

| Activitiy Category: | Activity Status: |
|-----------------------|-------------------------------------|
| Administration | Under Way |
| Project Number: | Project Title: |
| 08-DR-004 | ADMINISTRATION-MUNICIPALITIES |
| Projected Start Date: | Projected End Date: |
| 06/01/2010 | 06/01/2014 |
| Benefit Type: () | Completed Activity Actual End Date: |
| National Objective: | Responsible Organization: |
| N/A | MUNICIPALITY OF SAN LORENZO |

| Overall | Oct 1 thru Dec 31, 2010 | To Date |
|---|-------------------------|-------------|
| Total Projected Budget from All Sources | N/A | \$17,291.24 |
| Total Budget | \$0.00 | \$17,291.24 |
| Total Obligated | \$0.00 | \$17,291.24 |
| Total Funds Drawdown | \$0.00 | \$0.00 |
| Program Funds Drawdown | \$0.00 | \$0.00 |
| Program Income Drawdown | \$0.00 | \$0.00 |
| Program Income Received | \$0.00 | \$0.00 |
| Total Funds Expended | \$0.00 | \$0.00 |
| MUNICIPALITY OF SAN LORENZO | \$0.00 | \$0.00 |
| Most Impacted and Distressed Expended | \$0.00 | \$0.00 |
| Match Contributed | \$0.00 | \$0.00 |

Activity Description:

OVER ALL LOCAL GOVERMENT ADMINISTRATION.

Location Description:

MUNICIPALITY AREA

Activity Progress Narrative:

No administrative expenses for this quarter.

Accomplishments Performance Measures





| Activity Locations | City | County | State | Zip | Status / Accept |
|--|------|--------|-------|-----|-----------------|
| Other Funding Sources Budgeted - Detail No Other Match Funding Sources Found | | | | | |
| Other Funding Sources No Other Funding Sources Found Total Other Funding Sources | | | | | Amount |





08-DR-AB-60-LocalGovAdmSanta Isabel Over all local Goverment Administration

| Activitiy Category: | Activity Status: |
|-----------------------|-------------------------------------|
| Administration | Under Way |
| Project Number: | Project Title: |
| 08-DR-004 | ADMINISTRATION-MUNICIPALITIES |
| Projected Start Date: | Projected End Date: |
| 06/01/2010 | 06/01/2014 |
| Benefit Type: () | Completed Activity Actual End Date: |
| National Objective: | Responsible Organization: |
| N/A | SANTA ISABEL |

| Overall | Oct 1 thru Dec 31, 2010 | To Date |
|---|-------------------------|-------------|
| Total Projected Budget from All Sources | N/A | \$4,000.00 |
| Total Budget | \$0.00 | \$4,000.00 |
| Total Obligated | \$0.00 | \$17,291.24 |
| Total Funds Drawdown | \$0.00 | \$4,000.00 |
| Program Funds Drawdown | \$0.00 | \$4,000.00 |
| Program Income Drawdown | \$0.00 | \$0.00 |
| Program Income Received | \$0.00 | \$0.00 |
| Total Funds Expended | \$0.00 | \$4,000.00 |
| SANTA ISABEL2 | \$0.00 | \$4,000.00 |
| Most Impacted and Distressed Expended | \$0.00 | \$0.00 |
| Match Contributed | \$0.00 | \$0.00 |

Activity Description:

OVER ALL LOCAL GOVERMENT ADMINISTRATION

Location Description:

MUNICIPALITY AREA

Activity Progress Narrative:

No administrative expenses for this quarter.

Accomplishments Performance Measures





| Activity Locations | City | County | State | Zip | Status / Accept |
|--|------|--------|-------|-----|-----------------|
| Other Funding Sources Budgeted - Detail No Other Match Funding Sources Found | | | | | |
| Other Funding Sources No Other Funding Sources Found Total Other Funding Sources | | | | | Amount |



08-DR-AB-62-LocalGovAdm Utuado OVER ALL LOCALGOVADMINISTRATION

| Activitiy Category: | Activity Status: |
|-----------------------|-------------------------------------|
| Administration | Under Way |
| Project Number: | Project Title: |
| 08-DR-004 | ADMINISTRATION-MUNICIPALITIES |
| Projected Start Date: | Projected End Date: |
| 06/01/2010 | 06/01/2014 |
| Benefit Type: () | Completed Activity Actual End Date: |
| National Objective: | Responsible Organization: |
| N/A | MUNICIPALITY OF UTUADO |

| Overall | Oct 1 thru Dec 31, 2010 | To Date |
|---|-------------------------|-------------|
| Total Projected Budget from All Sources | N/A | \$17,291.24 |
| Total Budget | \$0.00 | \$17,291.24 |
| Total Obligated | \$0.00 | \$17,291.24 |
| Total Funds Drawdown | \$0.00 | \$0.00 |
| Program Funds Drawdown | \$0.00 | \$0.00 |
| Program Income Drawdown | \$0.00 | \$0.00 |
| Program Income Received | \$0.00 | \$0.00 |
| Total Funds Expended | \$0.00 | \$0.00 |
| MUNICIPALITY OF UTUADO | \$0.00 | \$0.00 |
| Most Impacted and Distressed Expended | \$0.00 | \$0.00 |
| Match Contributed | \$0.00 | \$0.00 |

Activity Description:

OVER ALL LOCAL GOVERMENT ADMINISTRATION

Location Description:

MUNICIPALITY AREA

Activity Progress Narrative:

Accomplishments Performance Measures





| Activity Locations | City | County | State | Zip | Status / Accept |
|--|------|--------|-------|-----|-----------------|
| Other Funding Sources Budgeted - Detail No Other Match Funding Sources Found | | | | | |
| Other Funding Sources No Other Funding Sources Found Total Other Funding Sources | | | | | Amount |





08-DR-AB-66-LocalGovAdmVillalba Over all Local Gov.Administration

| Activitiy Category: | Activity Status: |
|-----------------------|-------------------------------------|
| Administration | Under Way |
| Project Number: | Project Title: |
| 08-DR-004 | ADMINISTRATION-MUNICIPALITIES |
| Projected Start Date: | Projected End Date: |
| 06/01/2010 | 06/01/2014 |
| Benefit Type: () | Completed Activity Actual End Date: |
| National Objective: | Responsible Organization: |
| N/A | VILLALBA |

| Overall | Oct 1 thru Dec 31, 2010 | To Date |
|---|-------------------------|-------------|
| Total Projected Budget from All Sources | N/A | \$19,511.49 |
| Total Budget | \$0.00 | \$19,511.49 |
| Total Obligated | \$0.00 | \$17,291.24 |
| Total Funds Drawdown | \$0.00 | \$0.00 |
| Program Funds Drawdown | \$0.00 | \$0.00 |
| Program Income Drawdown | \$0.00 | \$0.00 |
| Program Income Received | \$0.00 | \$0.00 |
| Total Funds Expended | \$0.00 | \$0.00 |
| MUNICIPALITY OF VILLALBA | \$0.00 | \$0.00 |
| Most Impacted and Distressed Expended | \$0.00 | \$0.00 |
| Match Contributed | \$0.00 | \$0.00 |

Activity Description:

OVER ALL LOCAL GOVERMENT ADMINISTRATION

Location Description:

MUNICIPALITY AREA

Activity Progress Narrative:

No administrative expenses for this quarter.

Accomplishments Performance Measures





| Activity Locations | City | County | State | Zip | Status / Accept |
|--|------|--------|-------|-----|-----------------|
| Other Funding Sources Budgeted - Detail No Other Match Funding Sources Found | | | | | |
| Other Funding Sources No Other Funding Sources Found Total Other Funding Sources | | | | | Amount |



08-DR-AB-67-LocalGovAdm Yabucoa OVER ALL LOCALGOV ADMINISTRATION

| Activitiy Category: |
|-----------------------|
| Administration |
| Project Number: |
| 08-DR-004 |
| Projected Start Date: |
| 06/01/2010 |
| Benefit Type: () |
| National Objective: |
| N/A |

Activity Status: Under Way Project Title: ADMINISTRATION-MUNICIPALITIES Projected End Date: 06/01/2014 Completed Activity Actual End Date:

Responsible Organization: MUNICIPALITY OF YABUCOA

| Overall | Oct 1 thru Dec 31, 2010 | To Date |
|---|-------------------------|-------------|
| Total Projected Budget from All Sources | N/A | \$17,291.24 |
| Total Budget | \$0.00 | \$17,291.24 |
| Total Obligated | \$0.00 | \$17,291.24 |
| Total Funds Drawdown | \$4,000.00 | \$4,000.00 |
| Program Funds Drawdown | \$4,000.00 | \$4,000.00 |
| Program Income Drawdown | \$0.00 | \$0.00 |
| Program Income Received | \$0.00 | \$0.00 |
| Total Funds Expended | \$4,000.00 | \$4,000.00 |
| MUNICIPALITY OF YABUCOA | \$4,000.00 | \$4,000.00 |
| Most Impacted and Distressed Expended | \$0.00 | \$0.00 |
| Match Contributed | \$0.00 | \$0.00 |

Activity Description:

OVER ALL LOCAL GOVERMENT ADMINISTRATION

Location Description:

MUNICIPALITY AREA

Activity Progress Narrative:

Aquired professional services related to proposal submitted to OCAM.

Accomplishments Performance Measures



No Beneficiaries Performance Measures found.

Activity Locations

No Activity Locations found.

Other Funding Sources Budgeted - Detail

No Other Match Funding Sources Found

Other Funding Sources No Other Funding Sources Found Total Other Funding Sources Amount



08-DR-AB-68-LocalGovAdm Yauco OVER ALL LOCALGOV ADMINISTRATION

| Activitiy Category: | Activity Status: |
|-----------------------|-------------------------------------|
| Administration | Under Way |
| Project Number: | Project Title: |
| 08-DR-004 | ADMINISTRATION-MUNICIPALITIES |
| Projected Start Date: | Projected End Date: |
| 06/01/2010 | 06/01/2014 |
| Benefit Type: () | Completed Activity Actual End Date: |
| National Objective: | Responsible Organization: |
| N/A | MUNICIPALITY OF YAUCO |

| Overall | Oct 1 thru Dec 31, 2010 | To Date |
|---|-------------------------|-------------|
| Total Projected Budget from All Sources | N/A | \$17,291.24 |
| Total Budget | \$0.00 | \$17,291.24 |
| Total Obligated | \$0.00 | \$17,291.24 |
| Total Funds Drawdown | \$0.00 | \$0.00 |
| Program Funds Drawdown | \$0.00 | \$0.00 |
| Program Income Drawdown | \$0.00 | \$0.00 |
| Program Income Received | \$0.00 | \$0.00 |
| Total Funds Expended | \$0.00 | \$0.00 |
| MUNICIPALITY OF YAUCO | \$0.00 | \$0.00 |
| Most Impacted and Distressed Expended | \$0.00 | \$0.00 |
| Match Contributed | \$0.00 | \$0.00 |

Activity Description:

OVER ALL LOCAL GOVERMENT ADMINISTRATION

Location Description:

MUNICIPALITY AREA

Activity Progress Narrative:

No administrative expenses for this quarter.

Accomplishments Performance Measures





| Activity Locations | City | County | State | Zip | Status / Accept |
|--|------|--------|-------|-----|-----------------|
| Other Funding Sources Budgeted - Detail No Other Match Funding Sources Found | | | | | |
| Other Funding Sources No Other Funding Sources Found Total Other Funding Sources | | | | | Amount |



08-DR-AB-69-LocalGovAdm Humacao OVER ALL LOCAL GOV.ADMINISTRATIO

| Activitiy Category: | Activity Status: |
|-----------------------|-------------------------------------|
| Administration | Under Way |
| Project Number: | Project Title: |
| 08-DR-004 | ADMINISTRATION-MUNICIPALITIES |
| Projected Start Date: | Projected End Date: |
| 06/01/2010 | 06/01/2014 |
| Benefit Type: () | Completed Activity Actual End Date: |
| National Objective: | Responsible Organization: |
| N/A | MUNICIPALITY OF HUMACAO |

| Overall | Oct 1 thru Dec 31, 2010 | To Date |
|---|-------------------------|-------------|
| Total Projected Budget from All Sources | N/A | \$17,291.24 |
| Total Budget | \$0.00 | \$17,291.24 |
| Total Obligated | \$0.00 | \$17,291.24 |
| Total Funds Drawdown | \$0.00 | \$0.00 |
| Program Funds Drawdown | \$0.00 | \$0.00 |
| Program Income Drawdown | \$0.00 | \$0.00 |
| Program Income Received | \$0.00 | \$0.00 |
| Total Funds Expended | \$0.00 | \$0.00 |
| MUNICIPALITY OF HUMACAO | \$0.00 | \$0.00 |
| Most Impacted and Distressed Expended | \$0.00 | \$0.00 |
| Match Contributed | \$0.00 | \$0.00 |

Activity Description:

OVER ALL LOCAL GOVERMENT ADMINISTRATION.

Location Description:

MUNICIPALITY AREA

Activity Progress Narrative:

No administrative expenses for this quarter.

Accomplishments Performance Measures



| Activity Locations | City | County | State | Zip | Status / Accept |
|--|------|--------|-------|-----|-----------------|
| Other Funding Sources Budgeted - Detail No Other Match Funding Sources Found | | | | | |
| Other Funding Sources No Other Funding Sources Found Total Other Funding Sources | | | | | Amount |



08-DR-AB-71-LocalGovAdm Ponce OVER ALLLOCALGOV ADMINISTRATION

| Activitiy Category: | Activity Status: |
|-----------------------|-------------------------------------|
| Administration | Under Way |
| Project Number: | Project Title: |
| 08-DR-004 | ADMINISTRATION-MUNICIPALITIES |
| Projected Start Date: | Projected End Date: |
| 07/15/2010 | 06/01/2014 |
| Benefit Type: () | Completed Activity Actual End Date: |
| National Objective: | Responsible Organization: |
| N/A | MUNICIPALITY OF PONCE |

| Overall | Oct 1 thru Dec 31, 2010 | To Date |
|---|-------------------------|-------------|
| Total Projected Budget from All Sources | N/A | \$17,291.24 |
| Total Budget | \$0.00 | \$17,291.24 |
| Total Obligated | \$0.00 | \$17,291.24 |
| Total Funds Drawdown | \$0.00 | \$0.00 |
| Program Funds Drawdown | \$0.00 | \$0.00 |
| Program Income Drawdown | \$0.00 | \$0.00 |
| Program Income Received | \$0.00 | \$0.00 |
| Total Funds Expended | \$0.00 | \$0.00 |
| MUNICIPALITY OF PONCE | \$0.00 | \$0.00 |
| Most Impacted and Distressed Expended | \$0.00 | \$0.00 |
| Match Contributed | \$0.00 | \$0.00 |

Activity Description:

OVER ALL LOCAL GOVERMENT ADMINISTRATION.

Location Description:

MUNICIPALITY OF PONCE

Activity Progress Narrative:

No administrative expenses for this quarter.

Accomplishments Performance Measures



| Activity Locations | City | County | State | Zip | Status / Accept | | |
|--|------|--------|-------|-----|-----------------|--|--|
| Other Funding Sources Budgeted - Detail No Other Match Funding Sources Found | | | | | | | |
| Other Funding Sources No Other Funding Sources Found Total Other Funding Sources | | | | | Amount | | |

